Accident Reference: 49070 Slight Junc Exchange St/Queens Rd East to Junc Surrogate St Accident 71 of 119

Date & timeThursday 23/10/2008 10:45 Grid reference604950/295431 DistrictBreckland Primary roadB1077 Secondary roadB1077 WeatherFine LightingDaylight Crossing(human)No Human control within 50m	Speed limit
Crossing(physical)No crossing facility within 50m	SurfaceDry
	Did a police

Did a police officer attend?

Yes

## Accident Description

Veh 1 (Car), Slowing or Stopping from West to South; Veh 2 (M/Cycle over 500Cc), Going ahead Other from Northeast to South. Collision Diagram Info: Collision with Vehicle from left

2 Vehicles	
Vehicle number1 Other vehicle2 Vehicle classCar Junction locationMid junction Restricted location.On main carriageway DirectionWest South ManoeuvresStopping	First impactFront Hit object in c'way.None Hit object off c'way.None Parts damaged// Driver genderMale Driver age43
SkiddingNo Left c'wayDid not leave c'way TowingNo Foreign vehicleNot foreign	Hit and RunNo Breath testNegative Journey purpose
Vehicle number2 Other vehicle1 Vehicle classM/cycle > 500cc Junction locationMid junction	First impactOffside Hit object in c'wayNone Hit object off c'way.None
Restricted location.On main carriageway DirectionNorth east South ManoeuvresGoing ahead other SkiddingNo	Parts damaged / / Driver genderMale Driver age50
Left c'wayDid not leave c'way TowingNo Foreign vehicleNot foreign	Hit and RunNo Breath testNot requested Journey purpose
1 Casualty	
Casualty number1 Casualty classDriver or Rider GenderMale Age50	Car passengerNot a passenger PSV passengerNot a passenger Seat belt usage School pupilOther School

School ..... Pedestrian location.

Pedestrian movement.. Roadworker injured...

Severity.....Slight Vehicle no......2 Ped Direction.....

Accident Reference:0058744 Slight Station Road First Road: B1077, Second Road: B1077 Accident 72 of 119

Date & timeFriday 24/09/2010 11:45	Speed limit
Grid reference604955/295245	Road typeOne Way St
DistrictBreckland	Junction detailT or Staggered junction
Primary roadB1077	Junction controlGive way sign or uncontrolled
Secondary roadB1077	Special conditionsNone
WeatherRain Wind	Carriageway hazardsNone
LightingDaylight	Number of vehicles1
Crossing(human)No Human control within 50m	Number of casualties.1
Crossing(physical)No crossing facility within 50m	SurfaceWet
	Did a police

officer attend?

Yes

Accident Description Veh 1 (Car), Going ahead right Hand Bend from West to Southeast.

1 Vehicle			
Vehicle number1 Other vehicle0 Vehicle classCar Junction locationCleared junction or parked at junctio	First impactFront Hit object in c'way.None Hit object off c'way.None		
Restricted location.On main carriageway DirectionWest South east ManoeuvresGoing ahead right hand bend	Parts damaged / / Driver genderMale Driver age1		
SkiddingNo Left c'wayDid not leave c'way TowingNo Foreign vehicleNot foreign	Hit and RunNo Breath testNot requested Journey purposeJourney as part of work		
1 Casualty			
Casualty number1 Casualty classPedestrian	Car passengerNot a passenger PSV passengerNot a passenger		

	10. passongo1a passongo1
GenderFemale	Seat belt usage
Age74	School pupilOther
	School
SeveritySlight	Pedestrian locationIn carriageway, crossing elsewhere
Vehicle no1	Pedestrian movementCrossing from driver's nearside
Ped DirectionNortheast bound	Roadworker injuredNot applicable

Accident Reference:0056408 Church Street First Road: B1077, Second Road: C139 Accident 73 of 119 Slight Date & time.....Wednesday 28/04/2010 12:45 Speed limit.....30 Mph Grid reference.....604963/295420 Road type.....Single c'way District....Breckland Junction detail....Crossroads Primary road.....B1077 Junction control.....Give way sign or uncontrolled Secondary road.....C139 Special conditions...None Weather.....Fine Carriageway hazards..None Lighting.....Daylight Crossing(human)....No Human control within 50m Number of vehicles...2 Number of casualties.1 Crossing (physical)..No crossing facility within 50m Surface.....Dry Did a police

officer attend?

Yes

### Accident Description

Veh 1 (Car), Going ahead Other from South to North; Veh 2 (M/Cycle upto 125Cc), Going ahead Other from East to North.

2 Vehicles		
Vehicle number1 Other vehicle2 Vehicle classCar Junction locationMid junction Restricted location.On main carriageway DirectionSouth North ManoeuvresGoing ahead other	First impactNearside Hit object in c'way.None Hit object off c'way.None Parts damaged// Driver genderMale Driver age84	
SkiddingNo Left c'wayDid not leave c'way TowingNo Foreign vehicleNot foreign	Hit and RunNo Breath testNegative Journey purposeOther	
Vehicle number2 Other vehicle1 Vehicle classM/cycle 50 - 125cc Junction locationMid junction	First impactFront Hit object in c'way.None Hit object off c'way.None	
Restricted location.On main carriageway DirectionEast North ManoeuvresGoing ahead other SkiddingNo	Parts damaged / / Driver genderFemale Driver age20	
Left c'wayDid not leave c'way TowingNo Foreign vehicleNot foreign	Hit and RunNo Breath testNegative Journey purposeOther	
1 Casualty		
Casualty number1 Casualty classPassenger GenderFemale Age20	Car passengerNot a passenger PSV passengerNot a passenger Seat belt usage School pupilOther	

School ..... Pedestrian location..

Pedestrian movement.. Roadworker injured...

Severity.....Slight Vehicle no.....2 Ped Direction.....

Accident Reference:0057219 Slight Church Street First Road: B1077, Second Road: C139 Accident 74 of 119

Did a police officer attend? No - reported over the counter

Accident Description Veh 1 (Goods Vehicle >= 7.5T), turning left from East to South; Veh 2 (Car), Going ahead right Hand Bend from West to South.

First impactFront Hit object in c'way.None Hit object off c'way.None
Parts damaged / / Driver genderNot known Driver age1
Hit and RunYes Breath testNot contacted Journey purposeJourney as part of work
First impactNearside Hit object in c'way.None Hit object off c'way.None Parts damaged// Driver genderFemale Driver age20 Hit and RunNo
Breath testNot contacted Journey purposeOther
-

Casualty number1	Car passengerNot a passenger
Casualty classDriver or Rider	PSV passengerNot a passenger
GenderFemale	Seat belt usage
Age	School pupilOther
	School
SeveritySlight	Pedestrian location
Vehicle no2	Pedestrian movement
Ped Direction	Roadworker injured

Accident Reference:0058379 Slight Church Street First Road: B1077, Second Road: C139 Accident 75 of 119

Date & timeSunday 03/10/2010 18:00	Speed limit				
Grid reference604963/295420	Road typeSingle c'way				
DistrictBreckland	Junction detailCrossroads				
Primary roadB1077	Junction controlGive way sign or uncontrolled				
Secondary roadC139	Special conditionsNone				
WeatherRain	Carriageway hazardsNone				
LightingDark/lights lit	Number of vehicles2				
Crossing(human)No Human control within 50m	Number of casualties.1				
Crossing(physical)No crossing facility within 50m	SurfaceWet				
	Did a police				

Did a police officer attend? Yes

# Accident Description

Veh 1 (Car), Going ahead Other from West to East; Veh 2 (Car), Going ahead Other from Northeast to South.

2 Vehicles	
Vehicle number1 Other vehicle2 Vehicle classCar Junction locationEntering main road Restricted location.On main carriageway DirectionWest East ManoeuvresGoing ahead other SkiddingNo Left c'wayLeft c'way Offside TowingNo Foreign vehicleNot foreign	First impactFront Hit object in c'way.None Hit object off c'way.Other permanent object Parts damaged// Driver genderFemale Driver age58 Hit and RunNo Breath testNegative Journey purposeJourney as part of work
Vehicle number2 Other vehicle1 Vehicle classCar Junction locationMid junction Restricted location.On main carriageway DirectionNorth east South ManoeuvresGoing ahead other SkiddingNo Left c'wayDid not leave c'way TowingNo Foreign vehicleNot foreign	First impactOffside Hit object in c'way.None Hit object off c'way.None Parts damaged// Driver genderMale Driver age27 Hit and RunNo Breath testNegative Journey purposeOther
1 Casualty	
Casualty number1 Casualty classDriver or Rider GenderFemale Age58 SeveritySlight Vehicle no1	Car passengerNot a passenger PSV passengerNot a passenger Seat belt usage School pupilOther School Pedestrian movement

Pedestrian movement.. Roadworker injured...

Severity.....Slight Vehicle no.....1 Ped Direction.....

Accident Reference:0063164	Slight	Surrogate C139	Street	First Road: B1077	, Second Road:	Accident 76 of 119
Date & timeFriday 21/		5		Speed limit	-	
Grid reference604964/295401			Road typeSingle c'way			
DistrictBreckland				Junction detail	Crossroads	
Primary roadB1077			Junction controlGive way sign or uncontrolled			
Secondary roadC139			Special conditionsNone			
WeatherFine			Carriageway hazardsNone			
LightingDark/lights lit		Number of vehicles1				
Crossing(human)No Human control within 50m		Number of casualties.2				
Crossing(physical)Central Re	efuge only			Surface	Dry	
						Did a police

officer attend? Yes

Accident Description Veh 1 (Car), Going ahead Other from East to West.

1 Vehicle	
Vehicle number1 Other vehicle0 Vehicle classCar Junction locationMid junction Restricted location.On main carriageway	First impactFront Hit object in c'way.None Hit object off c'way.Road sign or signal Parts damaged / /
DirectionEast West ManoeuvresGoing ahead other SkiddingNo	Driver gender
Left c'wayNo TowingNo Foreign vehicleNot foreign	Hit and RunNo Breath testNegative Journey purposeCommuting to/from work
2 Casualties	
Casualty number1 Casualty classDriver or Rider GenderFemale Age	Car passengerNot a passenger PSV passengerNot a passenger Seat belt usage School pupilOther School
SeveritySlight Vehicle no1 Ped Direction	Pedestrian location Pedestrian movement Roadworker injured
Casualty number2 Casualty classPassenger GenderFemale Age56	Car passengerRear seat passenger PSV passengerNot a passenger Seat belt usage School pupilOther School
SeveritySlight Vehicle no1 Ped Direction	Pedestrian location Pedestrian movement Roadworker injured

78

Accident Reference:0056162		Surrogate Str 33176	eet First Road: B1077, Second Road: Accident 77 of 119	
Date & timeSunday 04 Grid reference604969/29 DistrictBreckland	5253		Speed limit	
Primary roadB1077 Secondary roadU33176			Junction controlGive way sign or uncontrolled Special conditionsNone	
WeatherFine LightingDark/ligh Crossing(human)No Human		5.0m	Carriageway hazardsNone Number of vehicles1 Number of casualties.1	
Crossing(physical)No crossi			SurfaceDry Did a police	

officer attend?

# Yes

Accident Description Veh 1 (Car), Going ahead right Hand Bend from North to West.

1 Vehicle	
Vehicle number1	
Other vehicle0	First impactFront
Vehicle classCar	Hit object in c'wayNone
Junction locationMid junction	Hit object off c'way.None
Restricted location.On main carriageway	Parts damaged / /
DirectionNorth West	Driver genderMale
ManoeuvresGoing ahead right hand bend	Driver age58
SkiddingNo	
Left c'wayDid not leave c'way	Hit and RunNo
TowingNo	Breath testNegative
Foreign vehicleNot foreign	Journey purposeOther
1 Casualty	
Casualty number1	Car passengerNot a passenger
Casualty classPedestrian	PSV passengerNot a passenger
GenderFemale	Seat belt usage
Age14	School pupilOther
	School
SeveritySlight	Pedestrian locationIn carriageway, crossing elsewhere
Vehicle no1	Pedestrian movementCrossing from driver's nearside
Ped DirectionNorthwest bound	Roadworker injuredNot applicable

Accident Reference: T100018	Slight	Surrogate	Street	First Road: B1077	Accide	ent 78 of 119
Date & timeMonday 15/ Grid reference604970/295 DistrictBreckland Primary roadB1077 Secondary road WeatherFine LightingDaylight Crossing(human)No Human c Crossing(physical)No crossin	372 ontrol with:	.n 50m		Speed limit	in 20m o	f junction
						Did a police officer

attend? Yes

Accident Description Veh 1 (M/Cycle over 500Cc), Going ahead Other from North to South. Collision Diagram Info: Crossing Road from Offside

1 Vehicle	
Vehicle number1 Other vehicle0 Vehicle classM/cycle > 500cc Junction locationNot at junction	First impactFront Hit object in c'wayNone Hit object off c'way.None
Restricted location.On main carriageway DirectionNorth South ManoeuvresGoing ahead other	Parts damaged / / Driver genderMale Driver age21
SkiddingOverturned Left c'wayDid not leave c'way TowingNo Foreign vehicleNot foreign	Hit and RunNo Breath testNegative Journey purposeCommuting to/from work
1 Casualty	
Casualty number1 Casualty classPedestrian GenderMale Age14	Car passengerNot a passenger PSV passengerNot a passenger Seat belt usage School pupilYes on way to or from school School
SeveritySlight Vehicle no1 Ped DirectionEast bound	Pedestrian locationIn carriageway, crossing elsewhere Pedestrian movementCrossing from driver's offside Roadworker injuredNot applicable

Accident Reference: T070301 Slight Junc U33092 Whitehouse La to Junc Connaught Rd Accident 79 of 119

Date & timeSaturday 08/12/2007 16:30 Grid reference604983/295212 DistrictBreckland Primary roadB1077 Secondary road WeatherRain Wind LightingDark/lights lit Crossing(human)No Human control within 50m Crossing(physical)No crossing facility within 50m	Speed limit
	Did a police

Did a police officer attend?

Yes

Accident Description Veh 1 (Car), Going ahead left Hand Bend from Northwest to Southeast; Veh 2 (Minibus), Parked from Parked to Parked. Collision Diagram Info: Collision with Parked Vehicle on Nearside

2 Vehicles			
Vehicle number1 Other vehicle2 Vehicle classCar Junction locationNot at junction	First impactFront Hit object in c'wayParked vehicle unlit Hit object off c'way.None		
Restricted location.On main carriageway DirectionNorth west South east ManoeuvresGoing ahead left hand bend	Parts damaged / / Driver genderMale Driver age68		
SkiddingNo Left c'wayDid not leave c'way TowingNo Foreign vehicleNot foreign	Hit and RunNo Breath testNegative Journey purpose		
Vehicle number2 Other vehicle1 Vehicle classMinibus Junction locationNot at junction Restricted location.On main carriageway DirectionParked Parked ManoeuvresParked SkiddingNo Left c'wayNo Left c'wayNo Foreign vehicleNot foreign	First impactBack Hit object in c'way.None Hit object off c'way.None Parts damaged// Driver genderMale Driver age56 Hit and RunNo Breath testNegative Journey purpose		
1 Casualty			
Casualty number1	Car passengerRear seat passenger		

Cabuarcy manaber	our pubbenger
Casualty classPassenger	PSV passengerNot a passenger
GenderMale	Seat belt usage
Age62	School pupilOther
	School
SeveritySlight	Pedestrian location
Vehicle no2	Pedestrian movement
Ped Direction	Roadworker injured

Accident Reference:0063558 Serious Station Road First Road: B1077, Second Road: B1077 Accident 80 of 119

Date & timeMonday 21/11/2011 10:05 Grid reference604983/295212 DistrictBreckland Primary roadB1077 Secondary roadB1077 WeatherOther LightingDaylight Crossing(human)No Human control within 50m Crossing(physical)No crossing facility within 50m	Speed limit
crossing(physical)No crossing facility within 50m	SurfaceWet Did a police

officer attend? Yes

## Accident Description

Ped Direction.....West bound

Veh 1 (Goods Vehicle Between 3.5T and 7.5T), Moving off from North to Southeast.

1 Vehicle			
Vehicle number1			
Other vehicle0	First impactFront Hit object in c'way.None Hit object off c'way.None Parts damaged / /		
Vehicle classGoods 3.5 - 7.5t			
Junction locationCleared junction or parked at junctio			
Restricted location.On main carriageway			
DirectionNorth South east	Driver genderMale		
ManoeuvresStarting	Driver age37		
SkiddingNo			
Left c'wayDid not leave c'way	Hit and RunNo		
TowingNo	Breath testNegative		
Foreign vehicleNot foreign	Journey purposeJourney as part of work		
1 Casualty			
Casualty number1	Car passengerNot a passenger		
Casualty classPedestrian	PSV passengerNot a passenger		
GenderMale	Seat belt usage		
Age	School pupilOther		
	School		
SeveritySerious	Pedestrian location In carriageway, crossing elsewhere		
Vehicle no1	Pedestrian movementCrossing from driver's nearside		
Ded Dimention West bound	Deeduculan iniunal Net conlinels		

Roadworker injured...Not applicable

Accident Reference:0057385 Slight Norwich Road First Road: B1077

## Accident 81 of 119

Date & timeTuesday 13/07/2010 15:30	Speed limit
Grid reference605044/295526	Road typeSingle c'way
DistrictBreckland	Junction detailNot at or within 20m of junction
Primary roadB1077	Junction control
Secondary road	Special conditionsNone
WeatherFine	Carriageway hazardsNone
LightingDaylight	Number of vehicles1
Crossing(human)No Human control within 50m	Number of casualties.1
Crossing(physical)No crossing facility within 50m	SurfaceDry
	Did a police

officer attend? No - reported over the counter

Accident Description Veh 1 (Car), Going ahead Other from Southwest to Northeast.

1 Vehicle	
Vehicle number1	
Other vehicle0	First impactOffside
Vehicle classCar	Hit object in c'wayNone
Junction locationNot at junction	Hit object off c'way.None
Restricted location.On main carriageway	Parts damaged / /
DirectionSouth west North east	Driver genderMale
ManoeuvresGoing ahead other	Driver age1
SkiddingNo	
Left c'wayDid not leave c'way	Hit and RunYes
TowingNo	Breath testNot contacted
Foreign vehicleNot foreign	Journey purposeOther
1 Casualty	
Casualty number1	Car passengerNot a passenger
Casualty classPedestrian	PSV passengerNot a passenger
GenderFemale	Seat belt usage
Age10	School pupilOther
	School
SeveritySlight	Pedestrian locationIn carriageway, crossing elsewhere
Vehicle no1	Pedestrian movementCrossing from driver's offside
Ped DirectionNorthwest bound	Roadworker injuredNot applicable

Accident Reference:0052026	Slight	Station Road First Road: B1077	
----------------------------	--------	--------------------------------	--

Accident 82 of 119

Date & timeFriday 29/05/2009 08:50 Grid reference605135/295014 DistrictBreckland Primary roadB1077 Secondary road WeatherDaylight Crossing(human)No Human control within 50m Crossing(human)No Human facility within 50m	Speed limit
Crossing (physical)No crossing facility within 50m	SurfaceDry

Did a police officer attend?

Yes

Accident Description Veh 1 (Car), Going ahead Other from Southeast to Northwest; Veh 2 (Goods Vehicle <= 3.5T), Going ahead Other from Southeast to Northwest. Collision Diagram Info: Tail End Collision

2 Vehicles			
Vehicle number1 Other vehicle2 Vehicle classCar Junction locationMid junction	First impactFront Hit object in c'way.None Hit object off c'way.None		
Restricted location.On main carriageway DirectionSouth east North west ManoeuvresGoing ahead other SkiddingNo	Parts damaged / / Driver genderMale Driver age17		
Left c'wayDid not leave c'way TowingNo Foreign vehicleNot foreign	Hit and RunNo Breath testNegative Journey purposeCommuting to/from work		
Vehicle number2 Other vehicle1 Vehicle classVan/Goods < 3.5t Junction locationMid junction	First impactBack Hit object in c'way.None Hit object off c'way.None		
Restricted location.On main carriageway DirectionSouth east North west ManoeuvresGoing ahead other SkiddingNo	Parts damaged / / Driver genderMale Driver age48		
Left c'wayDid not leave c'way TowingNo Foreign vehicleNot foreign	Hit and RunNo Breath testNegative Journey purposeJourney as part of work		
2 Casualties			

Casualty number1 Casualty classDriver or Rider GenderMale Age17	Car passengerNot a passenger PSV passengerNot a passenger Seat belt usage School pupilOther School
SeveritySlight Vehicle no1 Ped Direction	Pedestrian location Pedestrian movement Roadworker injured
	5
Casualty number2	Car passengerNot a passenger
Casualty classDriver or Rider GenderMale	PSV passengerNot a passenger Seat belt usage
Casualty classDriver or Rider	PSV passengerNot a passenger

Accident Reference:0065543	Slight	First Road	d: B107	7	Accident 83 of 119
Date & timeSaturday Grid reference605240/29 DistrictBreckland Primary roadB1077 Secondary road WeatherRain LightingDaylight Crossing(human)No Human Crossing(physical).No crossi	95820 d control withi	.n 50m		Speed limit	n 20m of junction
					Did a police

Did a police officer attend?

Yes

Accident Description Veh 1 (Car), Going ahead right Hand Bend from Southwest to Northeast; Veh 2 (Car), Going ahead left Hand Bend from Northeast to Southwest.

2 Vehicles	
Vehicle number1 Other vehicle2 Vehicle classCar Junction locationNot at junction	First impactFront Hit object in c'way.None Hit object off c'way.None
Restricted location.On main carriageway DirectionSouth west North east ManoeuvresGoing ahead right hand bend SkiddingYes	Parts damaged / / Driver genderMale Driver age33
Left c'wayDid not leave c'way TowingNo Foreign vehicleNot foreign	Hit and RunNo Breath testNegative Journey purposeOther
Vehicle number2 Other vehicle1 Vehicle classCar Junction locationNot at junction Restricted location.On main carriageway DirectionNorth east South west ManoeuvresGoing ahead left hand bend SkiddingYes Left c'wayDid not leave c'way	First impactFront Hit object in c'way.None Hit object off c'way.None Parts damaged// Driver genderMale Driver age48 Hit and RunNo
TowingNo Foreign vehicleNot foreign	Breath testNot requested Journey purposeJourney as part of work
1 Casualty	
Casualty number1	Car passengerNot a passenger

Casualty numberl	Car passengerNot a passenger
Casualty classDriver or Rider	PSV passengerNot a passenger
GenderMale	Seat belt usage
Age	School pupilOther
	School
SeveritySlight	Pedestrian location
Vehicle no2	Pedestrian movement
Ped Direction	Roadworker injured

Accident Reference:0063127 Slight Buckenham Road First Road: B1077, Second Road: 33127 Accident 84 of 119

Date & timeWednesday 19/10/2011 15:05 Grid reference605507/294478 DistrictBreckland Primary roadB1077 Secondary roadU33127 WeatherFine LightingDaylight Crossing(human)No Human control within 50m	Speed limit
Crossing(physical)No crossing facility within 50m	SurfaceDry
	Did a police

Did a police officer attend?

Yes

## Accident Description

Veh 1 (Car), Going ahead Other from North to South; Veh 2 (M/Cycle over 500Cc), Slowing or Stopping from North to South.

2 Vehicles	
Vehicle number1 Other vehicle2 Vehicle classCar Junction locationMid junction Restricted location.On main carriageway DirectionNorth South ManoeuvresGoing ahead other SkiddingNo	First impactFront Hit object in c'way.None Hit object off c'way.None Parts damaged// Driver genderMale Driver age18
Left c'way TowingNo Foreign vehicleNot foreign	Hit and RunNo Breath testNegative Journey purposeOther
<pre>Vehicle number2 Other vehicle1 Vehicle classM/cycle &gt; 500cc Junction locationMid junction Restricted location.On main carriageway DirectionNorth South ManoeuvresStopping SkiddingNo Left c'wayDid not leave c'way TowingNo Foreign vehicleNot foreign</pre>	First impactBack Hit object in c'way.None Hit object off c'way.None Parts damaged// Driver genderMale Driver age72 Hit and RunNo Breath testNegative Journey purposeOther
1 Casualty	
Casualty number1 Casualty classDriver or Rider GenderMale Age72	Car passengerNot a passenger PSV passengerNot a passenger Seat belt usage School pupilOther School

School ..... Pedestrian location..

Pedestrian movement.. Roadworker injured...

Severity.....Slight Vehicle no.....2 Ped Direction.....

Accident Reference: 48589	Slight	40/60 Sl South Junc U33090	Southern Ppy Bdy	Bethany to 10M South	Accident 85 of 119
Date & timeWednesday Grid reference605509/294 DistrictBreckland Primary roadB1077 Secondary roadU33127 WeatherFine LightingDaylight Crossing(human)No Human c Crossing(physical)No crossing	:ontrol with	in 50m	Junction detai	Single c'way LlT or Staggered colGive way sign tionsNone azardsNone ccles2 malties.1	
					Did a police officer

attend? Yes

Accident Description Veh 1 (Car), turning left from Southwest to Northwest; Veh 2 (Car), Going ahead Other from Northwest to Southeast. Collision Diagram Info: left Turn Joining Main Road - Head on

2 Vehicles		
Vehicle number1 Other vehicle2 Vehicle classCar Junction locationEntering main road Restricted location.On main carriageway DirectionSouth west North west ManoeuvresTurning left SkiddingNo Left c'wayDid not leave c'way TowingNo Foreign vehicleNot foreign	First impactOffside Hit object in c'way.None Hit object off c'way.None Parts damaged// Driver genderMale Driver age69 Hit and RunNo Breath testNot provided Journey purpose	
Vehicle number2 Other vehicle1 Vehicle classCar Junction locationMid junction Restricted location.On main carriageway DirectionNorth west South east ManoeuvresGoing ahead other SkiddingNo Left c'wayDid not leave c'way TowingNo Foreign vehicleNot foreign	First impactFront Hit object in c'way.None Hit object off c'way.None Parts damaged// Driver genderMale Driver age69 Hit and RunNo Breath testNegative Journey purpose	
1 Casualty		
Casualty number1 Casualty classDriver or Rider	Car passengerNot a passenger PSV passengerNot a passenger	

cabaarey namber	car passenger
Casualty classDriver or Rider	PSV passengerNot a passenger
GenderMale	Seat belt usage
Age69	School pupilOther
	School
SeveritySlight	Pedestrian location
Vehicle no1	Pedestrian movement
Ped Direction	Roadworker injured

### Accident Reference: 42923 Slight

Did a police officer attend?

Yes

Accident 86 of 119

Accident Description Veh 1 (Car), Going ahead left Hand Bend from Northeast to Southwest; Veh 2 (Car), Going ahead right Hand Bend from Southwest to Northeast. Collision Diagram Info: Head on Collision

2 Vehicles	
Vehicle number1 Other vehicle2 Vehicle classCar Junction locationNot at junction Restricted location.On main carriageway DirectionNorth east South west ManoeuvresGoing ahead left hand bend	First impactFront Hit object in c'way.None Hit object off c'way.None Parts damaged// Driver genderMale Driver age21
SkiddingNo Left c'wayDid not leave c'way TowingNo Foreign vehicleNot foreign	Hit and RunNo Breath testNegative Journey purpose
Vehicle number2 Other vehicle1 Vehicle classCar Junction locationNot at junction Restricted location.On main carriageway DirectionSouth west North east ManoeuvresGoing ahead right hand bend SkiddingYes Left c'wayDid not leave c'way TowingNo Foreign vehicleNot foreign	First impactFront Hit object in c'way.None Hit object off c'way.None Parts damaged// Driver genderMale Driver age24 Hit and RunNo Breath testNegative Journey purpose
1 Casualty	
Casualty number1	Car passengerRear seat passenger

Casualty classPassenger	PSV passengerNot a passenger
GenderMale	Seat belt usage
Age	School pupilOther
	School
SeveritySlight	Pedestrian location
Vehicle no2	Pedestrian movement
Ped Direction	Roadworker injured

Accident Reference:48759	Slight	40/60 Sl Junc U330	outhern	Ppy Bdy	Bethany	to 10M	í South	Acciden	t 87 of 1	L19
Date & timeMonday 2 Grid reference605573/2 DistrictBreckland Primary roadB1077 Secondary road WeatherFine LightingDaylight Crossing(human)No Human Crossing(physical)No cross	94341 1 control withi	.n 50m	Road t Juncti Juncti Specia Carria Number	limit cype on detai on contr l condit geway ha of vehi of casu ce	 ol ions zards cles2	Single ( Not at ( None None L	c'way or within	1 20m of	junction	
									id a poli	.ce

officer attend? Yes

# Accident Description

Veh 1 (Car), Overtaking Moving Veh on its Offside from North to South; Veh 2 (Pedal Cycle), Going ahead Other from North to South. Collision Diagram Info: Overtaking on Offside

2 Vehicles		
Vehicle number1 Other vehicle2 Vehicle classCar Junction locationNot at junction Restricted location.On main carriageway DirectionNorth South ManoeuvresO/T moving vehicle on its O/S SkiddingNo Left c'wayDid not leave c'way	First impactNearside Hit object in c'way.None Hit object off c'way.None Parts damaged// Driver genderNot known Driver age1 Hit and RunNo	
TowingNo Foreign vehicleNot foreign	Breath testNot contacted Journey purpose	
Vehicle number2 Other vehicle1 Vehicle classPedal Cycle Junction locationNot at junction Restricted location.On main carriageway DirectionNorth South ManoeuvresGoing ahead other SkiddingNo Left c'wayDid not leave c'way TowingNo Foreign vehicleNot foreign	First impactOffside Hit object in c'way.None Hit object off c'way.None Parts damaged / / Driver genderFemale Driver age15 Hit and RunNo Breath testNot applicable Journey purpose	
1 Casualty		
Casualty number1 Casualty classDriver or Rider GenderFemale Age15	Car passengerNot a passenger PSV passengerNot a passenger Seat belt usage School pupilOther School	
SeveritySlight Vehicle no2	Pedestrian location Pedestrian movement	

Pedestrian movement.. Roadworker injured...

Severity.....Slight Vehicle no......2 Ped Direction.....

Accident Reference:0063465	Slight Buck	enham Road First Road: B1077	Accident 88 of 119
Date & timeThursday Grid reference605585/2 DistrictBrecklan Primary roadB1077 Secondary road	94312		ngle c'way ing private drive or entrance ze way sign or uncontrolled
Weather Fog Mist		Carriageway bazards Non	

r....Fog 1 Lighting.....Daylight Crossing(human)....No Human control within 50m Crossing(physical)..No crossing facility within 50m

iageway hazards..None Number of vehicles...2 Number of casualties.1 Surface.....Wet

Did a police officer attend?

Yes

# Accident Description

Veh 1 (Car), turning left from Southwest to Northwest; Veh 2 (Goods Vehicle >= 7.5T), Going ahead Other from Northwest to Southeast.

2 Vehicles	
Vehicle number1 Other vehicle2 Vehicle classCar Junction locationEntering main road Restricted location.On main carriageway DirectionSouth west North west ManoeuvresTurning left SkiddingNo Left c'wayDid not leave c'way TowingNo	First impactFront Hit object in c'way.None Hit object off c'way.None Parts damaged// Driver genderMale Driver age28 Hit and RunNo Breath testNegative
Foreign vehicleNot foreign	Journey purposeJourney as part of work
Vehicle number2 Other vehicle1 Vehicle classGoods > 7.5t Junction locationMid junction Restricted location.On main carriageway DirectionNorth west South east ManoeuvresGoing ahead other SkiddingNo Left c'wayDid not leave c'way TowingArticulated veh. Foreign vehicleNot foreign	First impactFront Hit object in c'way.None Hit object off c'way.None Parts damaged// Driver genderMale Driver age64 Hit and RunNo Breath testNegative Journey purposeJourney as part of work
1 Casualty	
Casualty number1	Car passengerNot a passenger

Casualty numberl	Car passengerNot a passenger
Casualty classDriver or Rider	PSV passengerNot a passenger
GenderMale	Seat belt usage
Age	School pupilOther
	School
SeveritySlight	Pedestrian location
Vehicle no1	Pedestrian movement
Ped Direction	Roadworker injured

Accident Reference:0057567 Slight Buckenham Road First Road: B1077, Second Road: 33089 Accident 89 of 119

Date & timeSunday 11/07/2010 13:15	Speed limit60 Mph
Grid reference605731/294042	Road typeSingle c'way
DistrictBreckland	Junction detailT or Staggered junction
Primary roadB1077	Junction controlGive way sign or uncontrolled
Secondary roadU33089	Special conditionsOil or diesel
WeatherFine	Carriageway hazardsNone
LightingDaylight	Number of vehicles1
Crossing(human)No Human control within 50m	Number of casualties.1
Crossing(physical)No crossing facility within 50m	SurfaceDry
	Did a police

officer attend? Yes

Accident Description Veh 1 (M/Cycle over 500Cc), Going ahead left Hand Bend from South to Northwest.

1 Vehicle	
Vehicle number1 Other vehicle0 Vehicle classM/cycle > 500cc Junction locationMid junction Restricted location.On main carriageway DirectionSouth North west ManoeuvresSouth North west ManoeuvresSouth North west Left c'wayLeft c'way Offside TowingNo Foreign vehicleNot foreign	First impactNearside Hit object in c'way.None Hit object off c'way.Other permanent object Parts damaged// Driver genderFemale Driver age34 Hit and RunNo Breath testNegative Journey purposeOther
1 Casualty	
Casualty number1 Casualty classDriver or Rider Gender	Car passengerNot a passenger PSV passengerNot a passenger Seat belt usage School pupilOther School Pedestrian location Pedestrian movement Roadworker injured

### Accident Reference: T070212 Slight

Date & timeSaturday 01/09/2007 08:20 Grid reference605831/295289 DistrictBreckland Primary roadU33092 Secondary road WeatherFine LightingDaylight Crossing(human)No Human control within 50m Crossing(physical)No crossing facility within 50m	Speed limit
--	-------------

## Did a police officer

attend? Yes

Accident 90 of 119

Accident Description Veh 1 (Car), Going ahead right Hand Bend from Northeast to Southwest; Veh 2 (Car), Going ahead left Hand Bend from Southwest to Northeast. Collision Diagram Info: Head on Collision

2 Vehicles		
Vehicle number1 Other vehicle2 Vehicle classCar Junction locationNot at junction Restricted location.On main carriageway DirectionNorth east South west ManoeuvresGoing ahead right hand bend	First impactFront Hit object in c'way.None Hit object off c'way.Tree Parts damaged// Driver genderMale Driver age20	
SkiddingYes & Overturned Left c'wayLeft c'way nearside & rebounded TowingNo Foreign vehicleNot foreign	Hit and RunNo Breath testNegative Journey purpose	
Vehicle number2 Other vehicle1 Vehicle classCar Junction locationNot at junction Restricted location.On main carriageway DirectionSouth west North east ManoeuvresGoing ahead left hand bend SkiddingNo Left c'wayNo Foreign vehicleNot foreign	First impactFront Hit object in c'way.None Hit object off c'way.None Parts damaged// Driver genderMale Driver age32 Hit and RunNo Breath testNegative Journey purpose	
2 Casualties		
Casualty number1 Casualty classDriver or Rider	Car passengerNot a passenger PSV passengerNot a passenger	

Car passengerNot a passenger
PSV passengerNot a passenger
Seat belt usage
School pupilOther
School
Pedestrian location
Pedestrian movement
Roadworker injured
Car passengerFront seat passenger
PSV passengerNot a passenger
Seat belt usage
School pupilOther
School
Pedestrian location
Pedestrian movement
Roadworker injured

Accident Reference:0054452 Slight Norwich Road First Road: B1077, Second Road: 33096 Accident 91 of 119

Date & timeTuesday 24/11/2009 07:44	Speed limit40 Mph
Grid reference605881/296309	Road typeSingle c'way
DistrictBreckland	Junction detailT or Staggered junction
Primary roadB1077	Junction controlGive way sign or uncontrolled
Secondary roadU33096	Special conditionsNone
WeatherRain	Carriageway hazardsNone
LightingDaylight	Number of vehicles2
Crossing(human)No Human control within 50m	Number of casualties.1
Crossing(physical)No crossing facility within 50m	SurfaceWet
	Did a police

pol officer attend?

Yes

Accident Description Veh 1 (Car), turning right from South to Northeast; Veh 2 (Pedal Cycle), Going ahead Other from Northeast to Southwest. Collision Diagram Info: right Turn Joining Main Road - Head on

2 Vehicles	
Vehicle number1 Other vehicle2 Vehicle classCar Junction locationEntering main road Restricted location.On main carriageway DirectionSouth North east ManoeuvresTurning right SkiddingNo Left c'wayDid not leave c'way TowingNo Foreign vehicleNot foreign	First impactFront Hit object in c'way.None Hit object off c'way.None Parts damaged / / Driver genderFemale Driver age
Vehicle number2 Other vehicle1 Vehicle classPedal Cycle Junction locationMid junction Restricted location.On main carriageway DirectionNorth east South west ManoeuvresGoing ahead other SkiddingNo Left c'wayDid not leave c'way TowingNo Foreign vehicleNot foreign	First impactNearside Hit object in c'way.None Hit object off c'way.None Parts damaged / / Driver genderFemale Driver age37 Hit and RunNo Breath testNot applicable Journey purposeCommuting to/from work
1 Casualty	
Casualty number1 Casualty classDriver or Rider	Car passengerNot a passenger PSV passengerNot a passenger

Casualty classDriver or Rider	PSV passengerNot a passenger
GenderFemale	Seat belt usage
Age	School pupilOther
	School
SeveritySlight	Pedestrian location
Vehicle no2	Pedestrian movement
Ped Direction	Roadworker injured

Accident Reference:0055884 Slight Norwich Road First Road: B1077, Second Road: 33096 Accident 92 of 119

Date & timeSunday 14/03/2010 11:29	Speed limit40 Mph
Grid reference605881/296309	Road typeSingle c'way
DistrictBreckland	Junction detailT or Staggered junction
Primary roadB1077	Junction controlGive way sign or uncontrolled
Secondary roadU33096	Special conditionsNone
WeatherFine	Carriageway hazardsNone
LightingDaylight	Number of vehicles2
Crossing(human)No Human control within 50m	Number of casualties.4
Crossing(physical)No crossing facility within 50m	SurfaceDry

Did a police officer attend? Yes

Accident Description Veh 1 (Car), Overtaking Moving Veh on its Offside from Southwest to Northeast; Veh 2 (Car), turning right from Southwest to Southeast.

2 Vehicles	
Vehicle number1 Other vehicle2 Vehicle classCar Junction locationMid junction	First impactFront Hit object in c'wayNone Hit object off c'way.Other permanent object
Restricted location.On main carriageway DirectionSouth west North east ManoeuvresO/T moving vehicle on its O/S SkiddingYes	Parts damaged / / Driver genderFemale Driver age27
Left c'wayLeft c'way Offside TowingNo Foreign vehicleNot foreign	Hit and RunNo Breath testNegative Journey purposeOther
Vehicle number2 Other vehicle1 Vehicle classCar Junction locationLeaving main road	First impactOffside Hit object in c'wayNone Hit object off c'way.None
Restricted location.On main carriageway DirectionSouth west South east ManoeuvresTurning right SkiddingNo	Parts damaged / / Driver genderFemale Driver age34
Left c'wayNo TowingNo Foreign vehicleNot foreign	Hit and RunNo Breath testNegative Journey purposeOther

### 4 Casualties

Casualty number1	Car passengerNot a passenger
Casualty classDriver or Rider	PSV passengerNot a passenger
GenderFemale	Seat belt usage
Age27	School pupilOther
	School
SeveritySlight	Pedestrian location
Vehicle no1	Pedestrian movement
Ped Direction	Roadworker injured
Casualty number2	Car passengerNot a passenger
Casualty classDriver or Rider	PSV passengerNot a passenger
GenderFemale	Seat belt usage
Age	School pupilOther
5	School
SeveritySlight	Pedestrian location
Vehicle no2	Pedestrian movement
Ped Direction	Roadworker injured
Casualty number3	Car passenger
Casualty number3 Casualty classPassenger	Car passengerRear seat passenger
Casualty classPassenger	PSV passengerNot a passenger
Casualty classPassenger GenderFemale	PSV passengerNot a passenger Seat belt usage
Casualty classPassenger	PSV passengerNot a passenger Seat belt usage School pupilOther
Casualty classPassenger GenderFemale Age8	PSV passengerNot a passenger Seat belt usage
Casualty classPassenger GenderFemale	PSV passengerNot a passenger Seat belt usage School pupilOther School
Casualty classPassenger GenderFemale Age8 SeveritySlight	PSV passengerNot a passenger Seat belt usage School pupilOther School Pedestrian location
Casualty classPassenger GenderFemale Age8 SeveritySlight Vehicle no2 Ped Direction	PSV passengerNot a passenger Seat belt usage School pupilOther School Pedestrian location Pedestrian movement Roadworker injured
Casualty classPassenger GenderFemale Age8 SeveritySlight Vehicle no2 Ped Direction Casualty number4	PSV passengerNot a passenger Seat belt usage School pupilOther School Pedestrian location Pedestrian movement Roadworker injured Car passengerRear seat passenger
Casualty classPassenger GenderFemale Age	PSV passengerNot a passenger Seat belt usage School pupilOther School Pedestrian location. Pedestrian movement Roadworker injured Car passengerRear seat passenger PSV passengerNot a passenger
Casualty classPassenger Gender	PSV passengerNot a passenger Seat belt usage School pupilOther School Pedestrian location. Pedestrian movement. Roadworker injured Car passengerRear seat passenger PSV passengerNot a passenger Seat belt usage
Casualty classPassenger GenderFemale Age	PSV passengerNot a passenger Seat belt usage School pupilOther School Pedestrian location. Pedestrian movement. Roadworker injured Car passengerRear seat passenger PSV passengerNot a passenger Seat belt usage School pupilOther
Casualty classPassenger Gender	PSV passengerNot a passenger Seat belt usage School pupilOther School Pedestrian location Pedestrian movement Roadworker injured Car passengerRear seat passenger PSV passengerNot a passenger Seat belt usage School pupilOther School
Casualty classPassenger Gender	PSV passengerNot a passenger Seat belt usage School pupilOther School Pedestrian location. Pedestrian movement. Roadworker injured Car passengerRear seat passenger PSV passengerNot a passenger Seat belt usage School pupilOther School pupil Pedestrian location.
Casualty classPassenger Gender	PSV passengerNot a passenger Seat belt usage School pupilOther School Pedestrian location Pedestrian movement Roadworker injured Car passengerRear seat passenger PSV passengerNot a passenger Seat belt usage School pupilOther School

Accident Reference:0062104	Slight Norwich R	oad First Road: B1077	Accident 93 of 119
Date & timeSaturday Grid reference606038/25 DistrictBreckland Primary roadB1077 Secondary road WeatherFine LightingDaylight Crossing(human)No Human Crossing(physical)No crossi	06570 1 control within 50m	Speed limit60 Mph Road typeDual c'w Junction detailNot at o Junction control Special conditionsNone Carriageway hazardsNone Number of vehicles2 Number of casualties.1 SurfaceDry	
			Did a police

officer attend?

Yes

Accident Description Veh 1 (Car), Going ahead left Hand Bend from Southwest to North; Veh 2 (Car), Going ahead Other from North to Southwest.

2 Vehicles	
Vehicle number1 Other vehicle0 Vehicle classCar Junction locationNot at junction Restricted location.On main carriageway DirectionSouth west North ManoeuvresGoing ahead left hand bend SkiddingYes Left c'wayLeft c'way nearside & rebounded TowingNo Foreign vehicleNot foreign	First impactBack Hit object in c'way.Bollard/refuge Hit object off c'way.Other permanent object Parts damaged// Driver genderMale Driver age23 Hit and RunNo Breath testNegative Journey purposeOther
Vehicle number2 Other vehicle0 Vehicle classCar Junction locationNot at junction Restricted location.On main carriageway DirectionNoth South west ManoeuvresGoing ahead other SkiddingNo Left c'wayDid not leave c'way TowingNo Foreign vehicleNot foreign	First impactDid not impact Hit object in c'way.None Hit object off c'way.None Parts damaged// Driver genderMale Driver age43 Hit and RunNo Breath testNegative Journey purposeOther
1 Casualty Casualty number1 Casualty classDriver or Rider GenderMale Age23 SeveritySlight Vehicle no1 Ped Direction	Car passengerNot a passenger PSV passengerNot a passenger Seat belt usage School pupilOther School Pedestrian location. Pedestrian movement Roadworker injured

Accident Reference:0060250 Slight Norwich Road First Road: B1077, Second Road: A11 Accident 94 of 119

Primary roadB1077Junction controlGive way sign or uncontrolledSecondary roadAllSpecial conditionsNoneWeatherDaylightCarriageway hazardsNoneLightingDaylightNumber of vehicles1Crossing(human)No Human control within 50mNumber of casualties.1Crossing(physical)No crossing facility within 50mSurfaceDry	Secondary roadAll WeatherFine LightingDaylight Crossing(human)No Human control within 50m	Special conditionsNone Carriageway hazardsNone Number of vehicles1 Number of casualties.1
---	--	--

Did a police officer attend?

Yes

Accident Description Veh 1 (Car), turning left from East to Southwest.

1 Vehicle			
Vehicle number1 Other vehicle0 Vehicle classCar Junction locationEntering from slip road	First impactFront Hit object in c'way.None Hit object off c'way.None		
Restricted location.On main carriageway DirectionEast South west ManoeuvresTurning left	Parts damaged / / Driver genderMale Driver age40		
SkiddingNo Left c'wayDid not leave c'way TowingSingle Trailer Foreign vehicleNot foreign	Hit and RunNo Breath testNot requested Journey purposeOther		
1 Casualty			
Casualty number1 Casualty classPedestrian GenderFemale Age30	Car passengerNot a passenger PSV passengerNot a passenger Seat belt usage School pupilOther School		
SeveritySlight Vehicle no1 Ped DirectionSouth bound	Pedestrian locationIn carriageway, crossing elsewhere Pedestrian movementCrossing from driver's offside Roadworker injuredNot applicable		

Accident Reference:45708	Serious	40/60 Sl by J Slip Rd A11 L	Junc U33096 Mill Lane to Junc East Bnd Accident 95 of 119 L
Date & timeFriday 29/ Grid reference606139/296 DistrictBreckland Primary roadB1077 Secondary road572 WeatherFine LightingDaylight Crossing(human)No Human c	770	32	Speed limit60 Mph Road typeSingle c'way Junction detailT or Staggered junction Junction controlGive way sign or uncontrolled Special conditionsNone Carriageway hazardsNone Number of vehicles2 Number of casualties.3
Crossing(physical)No crossin	g facility w	vithin 50m	SurfaceDry Did a police

officer attend?

Yes

Accident Description Veh 1 (Car), turning right from North to Southwest; Veh 2 (Goods Vehicle >= 7.5T), Going ahead Other from Southwest to Southeast. Collision Diagram Info: right Turn Joining Main Road - Head on

2 Vehicles	
Vehicle number1 Other vehicle2 Vehicle classCar Junction locationEntering main road	First impactOffside Hit object in c'way.None Hit object off c'way.None
Restricted location.On main carriageway DirectionNorth South west ManoeuvresTurning right SkiddingNo	Parts damaged / / Driver genderFemale Driver age18
Left c'way TowingNo Foreign vehicleNot foreign	Hit and RunNo Breath testNot provided Journey purpose
Vehicle number2 Other vehicle1 Vehicle classGoods > 7.5t Junction locationMid junction	First impactFront Hit object in c'way.None Hit object off c'way.None
Restricted location.On main carriageway DirectionSouth west South east ManoeuvresGoing ahead other SkiddingNo	Parts damaged / / Driver genderMale Driver age40
Left c'way TowingSingle Trailer Foreign vehicleNot foreign	Hit and RunNo Breath testNegative Journey purpose

3 Casualties

Casualty number1 Casualty classDriver or Rider GenderFemale Age18 SeveritySerious Vehicle no1 Ped Direction	Car passengerNot a passenger PSV passengerNot a passenger Seat belt usage School pupilOther School Pedestrian location Pedestrian movement Roadworker injured
Casualty number2 Casualty classPassenger GenderFemale Age	Car passengerFront seat passenger PSV passengerNot a passenger Seat belt usage School pupilOther School Pedestrian location Pedestrian movement Roadworker injured
Casualty number3 Casualty classPassenger GenderFemale Age18 SeveritySerious Vehicle no1 Ped Direction	Car passengerRear seat passenger PSV passengerNot a passenger Seat belt usage School pupilOther School Pedestrian location Pedestrian movement Roadworker injured

Accident Reference:0052552	Slight	First Roa	d: A11,	Second Road: All	Accident 96 of 119
Date & timeMonday 06, Grid reference606170/299 DistrictBreckland Primary roadAll Secondary roadAll WeatherFine LightingDaylight Crossing(human)No Human of Crossing(physical)No crossing	6650 control with	in 50m		Speed limit70 Mph Road typeDual c'way Junction detailSlip Road Junction controlGive way sign of Special conditionsNone Carriageway hazardsNone Number of vehicles1 Number of casualties.1 SurfaceDry	or uncontrolled
					Did a police officer

attend? Yes

Accident Description Veh 1 (Car), Going ahead Other from Northeast to Southwest. Collision Diagram Info: Losing Control

1 Vehicle	
Vehicle number1	
Other vehicle0	First impactOffside
Vehicle classCar	Hit object in c'wayBollard/refuge
Junction locationMid junction	Hit object off c'way.None
Restricted location.On main carriageway	Parts damaged / /
DirectionNorth east South west	Driver genderFemale
ManoeuvresGoing ahead other	Driver age29
SkiddingNo	
Left c'w̆ayLeft c'way near-side	Hit and RunNo
TowingNo	Breath testNot requested
Foreign vehicleNot foreign	Journey purposeTaking pupil to/from school
1 Casualty	
Casualty number1	Car passengerNot a passenger
Casualty classDriver or Rider	PSV passengerNot a passenger
GenderFemale	Seat belt usage
Age	School pupilOther
	School
SeveritySlight	Pedestrian location
Vehicle no1	Pedestrian movement
Ped Direction	Roadworker injured

### Accident Reference: T080100 Serious

Did a police officer attend?

Yes

Accident 97 of 119

Accident Description Veh 1 (Goods Vehicle <= 3.5T), Going ahead Other from Northeast to Southwest. Collision Diagram Info: Losing Control

1 Vehicle	
Vehicle number1	
Other vehicle0	First impactFront
Vehicle classVan/Goods < 3.5t	Hit object in c'wayNone
Junction locationNot at junction	Hit object off c'way.Road sign or signal
Restricted location.On main carriageway	Parts damaged / /
DirectionNorth east South west	Driver genderMale
ManoeuvresGoing ahead other	Driver age44
SkiddingYes & Overturned	Hit and Dun No
Left c'wayLeft c'way near-side	Hit and RunNo Breath testNegative
TowingNo Foreign vehicleNot foreign	Journey purpose
1 Casualty	
Casualty number1	Car passengerNot a passenger
Casualty classDriver or Rider	PSV passengerNot a passenger
GenderMale	Seat belt usage
Age44	School pupilOther
	School
SeveritySerious	Pedestrian location
Vehicle no1	Pedestrian movement
Ped Direction	Roadworker injured

Accident Reference:0053674 Slight Norwich Road First Road: C572, Second Road: 33097 Accident 98 of 119

Date & timeWednesday 30/09/2009 21:49 Grid reference606221/296929 DistrictBreckland Primary roadC572 Secondary roadU33097 WeatherFine LightingDark/no lights	Speed limit
Crossing (human)No Human control within 50m	Number of casualties.1
Crossing(physical)No crossing facility within 50m	SurfaceDry

Did a police officer attend?

Yes

## Accident Description

Veh 1 (Car), turning right from Northeast to Southwest; Veh 2 (Car), Going ahead Other from Southwest to Northeast. Collision Diagram Info: right Turn Joining Main Road - Head on

2 Vehicles	
Vehicle number1 Other vehicle2 Vehicle classCar Junction locationEntering main road Restricted location.On main carriageway DirectionNorth east South west ManoeuvresTurning right SkiddingNo Left c'wayDid not leave c'way TowingNo Foreign vehicleNot foreign	First impactFront Hit object in c'way.None Hit object off c'way.None Parts damaged// Driver genderMale Driver age22 Hit and RunNo Breath testNegative Journey purposeOther
Vehicle number2 Other vehicle1 Vehicle classCar Junction locationMid junction Restricted location.On main carriageway DirectionSouth west North east ManoeuvresGoing ahead other SkiddingNo Left c'wayDid not leave c'way TowingNo Foreign vehicleNot foreign	First impactNearside Hit object in c'way.None Hit object off c'way.None Parts damaged// Driver genderFemale Driver age41 Hit and RunNo Breath testNegative Journey purposeOther
1 Casualty	
Casualty number1 Casualty classPassenger GenderFemale Age16 SeveritySlight	Car passengerFront seat passenger PSV passengerNot a passenger Seat belt usage School pupilOther School Pedestrian location
Vehicle no1	Pedestrian movement

Pedestrian movement.. Roadworker injured...

Age.....16 Severity.....Slight Vehicle no.....1 Ped Direction.....

Accident Date BETWEEN '01-Jul-2007' AND '30-Jun-2012'

Accident Reference:0053086	Slight	First Road: All	Accident 99 of 119
Date & timeSaturday Grid reference606310/29 DistrictBreckland Primary roadAll Secondary road WeatherFine LightingDaylight Crossing(human)No Human Crossing(physical)No crossi	6740 control withi	n 50m	Speed limit
			Did a police

Did a police officer attend?

Yes

# Accident Description

2 Wahialaa

Veh 1 (Car), Going ahead Other from Southwest to Northeast; Veh 2 (Car), Changing Lane to left from Southwest to Northeast. Collision Diagram Info: Changing Lanes to left

2 Vehicles	
Vehicle number1 Other vehicle2 Vehicle classCar Junction locationNot at junction Restricted location.On main carriageway DirectionSouth west North east ManoeuvresGoing ahead other SkiddingYes & Overturned Left c'wayLeft c'way near-side TowingNo Foreign vehicleNot foreign	First impactFront Hit object in c'way.None Hit object off c'way.Entered ditch Parts damaged// Driver genderMale Driver age42 Hit and RunNo Breath testNegative Journey purposeOther
Vehicle number2 Other vehicle1 Vehicle classCar Junction locationNot at junction Restricted location.On main carriageway DirectionSouth west North east ManoeuvresChanging lane to left SkiddingNo Left c'wayDid not leave c'way TowingNo Foreign vehicleNot foreign	First impactFront Hit object in c'way.None Hit object off c'way.None Parts damaged/ Driver genderMale Driver age52 Hit and RunYes Breath testNegative Journey purposeOther
2 Casualties Casualty number1 Casualty classDriver or Rider GenderMale Age42 SeveritySlight Vehicle no1 Ped Direction	Car passengerNot a passenger PSV passengerNot a passenger Seat belt usage School pupilOther School Pedestrian location Pedestrian movement Roadworker injured

Car passenger.....Front seat passenger PSV passenger....Not a passenger

Seat belt usage.....

Pedestrian movement..

Roadworker injured...

School pupil.....Other School ..... Pedestrian location..

Casualty number....2 Casualty class.....Passenger Gender.....Female Age.....27 Severity.....Slight Vehicle no.....1

Ped Direction.....

Accident Reference:0058741	Slight	First Road	1: A11,	Second Road: All	Accident 100 of 119
Date & timeTuesday 26 Grid reference606360/296 DistrictBreckland Primary roadAll Secondary roadAll WeatherRain LightingDark/no li Crossing(human)No Human c Crossing(physical)No crossin	ghts control within	n 50m		Speed limit70 Mph Road typeDual c'way Junction detailSlip Road Junction controlGive way sign o Special conditionsNone Carriageway hazardsNone Number of vehicles2 Number of casualties.1 SurfaceWet	r uncontrolled
					Did a police officer

attend? Yes

Accident Description Veh 1 (Goods Vehicle <= 3.5T), Going ahead Other from Southwest to Northeast; Veh 2 (Car), Slowing or Stopping from Southwest to Northeast.

2 Vehicles	
Vehicle number1 Other vehicle2 Vehicle classVan/Goods < 3.5t Junction locationApproaching or parked on approach to Restricted location.On main carriageway DirectionSouth west North east ManoeuvresGoing ahead other SkiddingYes	First impactFront Hit object in c'way.None Hit object off c'way.None Parts damaged/ Driver genderMale Driver age44
Left c'wayLeft c'way near-side TowingNo Foreign vehicleNot foreign	Hit and RunNo Breath testNegative Journey purposeJourney as part of work
Vehicle number2 Other vehicle1 Vehicle classCar Junction locationApproaching or parked on approach to Restricted location.On main carriageway DirectionSouth west North east ManoeuvresStopping	First impactBack Hit object in c'way.None Hit object off c'way.None Parts damaged// Driver genderMale Driver age38
SkiddingNo Left c'wayDid not leave c'way TowingNo Foreign vehicleNot foreign	Hit and RunNo Breath testNegative Journey purposeOther

Casualty number1 Casualty classPassenger	Car passengerFront seat passenger PSV passengerNot a passenger
GenderFemale	Seat belt usage
Age	School pupilOther
	School
SeveritySlight	Pedestrian location
Vehicle no2	Pedestrian movement
Ped Direction	Roadworker injured

102

Accident Reference:0065900	Slight	First R	bad: (	2572	Accie	dent 101 of 119
Date & timeFriday 01 Grid reference606530/29 DistrictBreckland Primary roadC572 Secondary road WeatherFine LightingDaylight Crossing(human)No Human Crossing(physical)No crossi:	6070 control with	nin 50m	m		Speed limit60 Mph Road typeSingle c'way Junction detailNot at or within 20m Junction control Special conditionsNone Carriageway hazardsNone Number of vehicles1 Number of casualties.1 SurfaceDry	of junction
						Did a police officer

attend? Yes

Accident Description Veh 1 (M/Cycle upto 125Cc), Going ahead Other from Northeast to Southwest.

1 Vehicle				
Vehicle number1 Other vehicle0 Vehicle classM/cycle 50 - 125cc Junction locationNot at junction	First impactFront Hit object in c'way.None Hit object off c'way.None			
Restricted location.On main carriageway DirectionNorth east South west ManoeuvresGoing ahead other	Parts damaged / / Driver genderMale Driver age31			
SkiddingNo Left c'wayDid not leave c'way TowingNo Foreign vehicleNot foreign	Hit and RunNo Breath testNot contacted Journey purposeOther			
1 Casualty				
Casualty number1 Casualty classDriver or Rider GenderMale Age31	Car passengerNot a passenger PSV passengerNot a passenger Seat belt usage School pupilOther School			
SeveritySlight Vehicle no1 Ped Direction	Pedestrian location Pedestrian movement Roadworker injured			

Accident Reference:0050336 Borough Lane First Road: 33089, Second Road: 33091 Accident 102 of 119 Slight Date & time.....Saturday 24/01/2009 21:55 Speed limit.....60 Mph Grid reference.....606580/294290 Road type.....Single c'way District.....Breckland Primary road.....U33089 Junction detail.....Other Junction Junction control.....Give way sign or uncontrolled Secondary road.....U33091 Special conditions...None Weather.....Fine Carriageway hazards..None Lighting......Dark/no lights Crossing(human).....No Human control within 50m Number of vehicles...1 Number of casualties.1 Crossing (physical) .. No crossing facility within 50m Surface.....Ice Did a police officer

> **attend?** Yes

# Accident Description

Veh 1 (Car), Going ahead left Hand Bend from Southwest to North. Collision Diagram Info: Losing Control - left Hand Bend

1 Vehicle	
Vehicle number1	
Other vehicle0	First impactOffside
Vehicle classCar	Hit object in c'wayNone
Junction locationMid junction	Hit object off c'way.Entered ditch
Restricted location.On main carriageway	Parts damaged / /
DirectionSouth west North	Driver genderMale
ManoeuvresGoing ahead left hand bend	Driver age
SkiddingYes & Overturned	
Left c'wayLeft c'way Offside	Hit and RunNo
TowingNo	Breath testNegative
Foreign vehicleNot foreign	Journey purposeOther
1 Casualty	
Casualty number1	Car passengerFront seat passenger
Casualty classPassenger	PSV passengerNot a passenger
GenderFemale	Seat belt usage
Age	School pupilOther
	School
SeveritySlight	Pedestrian location
Vehicle no1	Pedestrian movement
Ped Direction	Roadworker injured

104

Accident Reference:0060190 Slight First Road: All

Date & timeThursday 24/02/2011 02:18	Speed limit70 Mph
Grid reference606610/296880	Road typeDual c'way
DistrictBreckland	Junction detailNot at or within 20m of junction
Primary roadAll	Junction control
Secondary road	Special conditionsNone
WeatherFine	Carriageway hazardsNone
LightingDark/no lights	Number of vehicles1
Crossing(human)No Human control within 50m	Number of casualties.1
Crossing(physical)No crossing facility within 50m	SurfaceWet
	Did a police

officer attend?

Yes

Accident 103 of 119

Accident Description Veh 1 (Car), Going ahead Other from Southwest to Northeast.

1 Vehicle				
Vehicle number1				
Other vehicle0	First impactFront			
Vehicle classCar	Hit object in c'wayNone			
Junction locationNot at junction	Hit object off c'way.Nearside/offside crash barrier			
Restricted location.On main carriageway	Parts damaged / /			
DirectionSouth west North east	Driver genderMale			
ManoeuvresGoing ahead other	Driver age22			
SkiddingNo				
Left c'ẃayLeft c'way near-side	Hit and RunNo			
TowingNo	Breath testNegative			
Foreign vehicleNot foreign	Journey purposeOther			
1 Casualty				
Casualty number1	Car passengerNot a passenger			
Casualty classDriver or Rider	PSV passengerNot a passenger			
GenderMale	Seat belt usage			
Age	School pupilOther			
	School			
SeveritySlight	Pedestrian location			
Vehicle no1	Pedestrian movement			
Ped Direction	Roadworker injured			

Accident Date BETWEEN '01-Jul-2007' AND '30-Jun-2012'

Accident Reference:0061754	Slight	First Road: All	Accident 104 of 119
Date & timeTuesday 05 Grid reference606840/290 DistrictBreckland Primary roadAll Secondary road WeatherFine LightingDaylight Crossing(human)No Human of Crossing(physical)No crossing	6970 control wit	hin 50m	Speed limit70 Mph Road typeDual c'way Junction detailNot at or within 20m of junction Junction control Special conditionsNone Carriageway hazardsNone Number of vehicles3 Number of casualties.1 SurfaceDry
			Did a police

officer attend? Yes

Accident Description Veh 1 (Car), Moving off from Southwest to Northeast; Veh 2 (Car), Going ahead Other from Southwest to Northeast; Veh 3 (Car), Going ahead Other from Southwest to Northeast. 2 Wahial

3 Vehicles	
Vehicle number1 Other vehicle0 Vehicle classCar Junction locationNot at junction Restricted location.Leaving lay-by DirectionSouth west North east ManoeuvresStarting SkiddingNo Left c'wayDid not leave c'way TowingNo Foreign vehicleNot foreign	First impactDid not impact Hit object in c'way.None Hit object off c'way.None Parts damaged / / Driver genderNot known Driver age1 Hit and RunNon-stop vehicle, not hit Breath testNot contacted Journey purposeOther
Vehicle number2 Other vehicle3 Vehicle classCar Junction locationNot at junction Restricted location.On main carriageway DirectionSouth west North east ManoeuvresGoing ahead other SkiddingYes Left c'wayDid not leave c'way TowingNo Foreign vehicleNot foreign	First impactBack Hit object in c'way.None Hit object off c'way.None Parts damaged / / Driver genderFemale Driver age30 Hit and RunNo Breath testNegative Journey purposeOther
Vehicle number3 Other vehicle2 Vehicle classCar Junction locationNot at junction Restricted location.On main carriageway DirectionSouth west North east ManoeuvresGoing ahead other SkiddingYes Left c'wayDid not leave c'way TowingNo Foreign vehicleNot foreign	First impactFront Hit object in c'way.None Hit object off c'way.None Parts damaged// Driver genderMale Driver age63 Hit and RunNo Breath testNegative Journey purposeOther
1 Casualty	
Casualty number1	Car passengerFront seat passenger

Casually Humber	car passenger
Casualty classPassenger	PSV passengerNot a passenger
GenderFemale	Seat belt usage
Age61	School pupilOther
	School
SeveritySlight	Pedestrian location
Vehicle no3	Pedestrian movement
Ped Direction	Roadworker injured

106

Accident Date BETWEEN '01-Jul-2007' AND '30-Jun-2012'

Accident Reference:0057872	Slight	First	Road:	A11	Accident 105 of 119
Date & timeSunday 22 Grid reference607080/29 DistrictBreckland Primary roadAll Secondary road WeatherDaylight Crossing(human)No Human Crossing(physical)No crossi	7080 control with	in 50m	50m		Speed limit70 Mph Road typeDual c'way Junction detailNot at or within 20m of junction Junction control Special conditionsNone Carriageway hazardsNone Number of vehicles2 Number of casualties.2 SurfaceDry
					Did a police

office attend? Yes

Accident Description Veh 1 (Car), Going ahead Other from Northeast to Southwest; Veh 2 (Car), Going ahead Other from Northeast to Southwest.

2 Vehicles	
Vehicle number1	First impactBack
Other vehicle2	Hit object in c'way.None
Vehicle classCar	Hit object off c'way.Nearside/offside crash barrier
Junction locationNot at junction	Parts damaged / /
Restricted location.On main carriageway DirectionNorth east South west ManoeuvresGoing ahead other SkiddingYes	Driver genderMale Driver age45
Left c'wayLeft c'way nearside & rebounded	Hit and RunNo
TowingNo	Breath testNegative
Foreign vehicleNot foreign	Journey purposeOther
Vehicle number2 Other vehicle1 Vehicle classCar Junction locationNot at junction Restricted location.On main carriageway DirectionNorth east South west ManoeuvresGoing ahead other SkiddingYes & Overturned Left c'wayLeft c'way nearside & rebounded	First impactFront Hit object in c'way.None Hit object off c'way.Nearside/offside crash barrier Parts damaged// Driver genderFemale Driver age21 Hit and RunNo
TowingNo	Breath testNegative
Foreign vehicleNot foreign	Journey purposeOther
2 Casualties	
Casualty number1	Car passengerNot a passenger
Casualty classDriver or Rider	PSV passengerNot a passenger

Casualty classDriver or Rider GenderFemale Age21	PSV passengerNot a passenger Seat belt usage School pupilOther School
SeveritySlight	Pedestrian location
Vehicle no2	Pedestrian movement
Ped Direction	Roadworker injured
Casualty number2 Casualty classPassenger GenderFemale Age21	Car passengerFront seat passenger PSV passengerNot a passenger Seat belt usage School pupilOther School
SeveritySlight	Pedestrian location
Vehicle no2	Pedestrian movement
Ped Direction	Roadworker injured

### Accident Reference: 46650 Slight

Date & timeMonday 05/05/2008 19:46 Grid reference607180/297127 DistrictBreckland Primary roadAll Secondary road WeatherFine LightingDaylight Crossing(human)No Human control within 50m	Speed limit
Crossing(human)No Human control within 50m	Number of casualties.2
Crossing(physical)No crossing facility within 50m	SurfaceDry

Did a police officer attend?

Yes

Accident 106 of 119

Accident Description Veh 1 (Car), Going ahead Other from Southwest to Northeast. Collision Diagram Info: Losing Control

1 Vehicle	
Vehicle number1	
Other vehicle0	First impactFront
Vehicle classCar	Hit object in c'wayNone
Junction locationNot at junction	Hit object off c'way.Road sign or signal
Restricted location.On main carriageway DirectionSouth west North east ManoeuvresGoing ahead other SkiddingNo	Parts damaged / / Driver genderFemale Driver age28
Left c'wayLeft c'way near-side	Hit and RunNo
TowingNo	Breath testNegative
Foreign vehicleNot foreign	Journey purpose
2 Casualties	
Casualty number1	Car passengerNot a passenger
Casualty classDriver or Rider	PSV passengerNot a passenger
GenderFemale	Seat belt usage
Age	School pupilOther
	School
SeveritySlight	Pedestrian location
Vehicle no1	Pedestrian movement
Ped Direction	Roadworker injured
Casualty number2	Car passengerFront seat passenger
Casualty classPassenger	PSV passengerNot a passenger
GenderMale	Seat belt usage
Age27	School pupilOther
	School
SeveritySlight	Pedestrian location
Vehicle no1	Pedestrian movement
Ped Direction	Roadworker injured

Accident Reference:0050317	Slight	First Road: All	Accident 107 of 119
Date & timeMonday 19 Grid reference607220/29 DistrictBreckland Primary roadAll Secondary road WeatherBain LightingDark/unkn Crossing(human)No Human Crossing(physical)No crossi	7170 own control with	in 50m	Speed limit70 Mph Road typeDual c'way Junction detailOther Junction Junction controlGive way sign or uncontrolled Special conditionsNone Carriageway hazardsNone Number of vehicles3 Number of casualties.1 SurfaceWet
			Did a police

## officer

**attend?** Yes

## Accident Description

Veh 1 (Car), turning left from Northwest to Northeast; Veh 2 (Car), Going ahead Other from Southwest to Northeast; Veh 3 (Car), Going ahead Other from Southwest to Northeast. Collision Diagram Info: Losing Control

3 Vehicles	
Vehicle number1 Other vehicle0 Vehicle classCar Junction locationEntering main road Restricted location.On main carriageway DirectionNorth west North east ManoeuvresTurning left SkiddingNo	First impactDid not impact Hit object in c'way.None Hit object off c'way.None Parts damaged/ Driver genderMale Driver age24
Left c'way TowingNo Foreign vehicleNot foreign	Hit and RunNo Breath testNegative Journey purposeOther
Vehicle number2 Other vehicle0 Vehicle classCar Junction locationMid junction Restricted location.On main carriageway DirectionSouth west North east ManoeuvresGoing ahead other SkiddingNo Left c'wayDid not leave c'way TowingNo	First impactDid not impact Hit object in c'way.None Hit object off c'way.None Parts damaged// Driver genderMale Driver age62 Hit and RunNo Breath testNegative
Foreign vehicleNot foreign	Journey purposeOther
Vehicle number3 Other vehicle0 Vehicle classCar Junction locationCleared junction or parked at junctio Restricted location.On main carriageway DirectionSouth west North east ManoeuvresGoing ahead other Skidding	First impactOffside Hit object in c'way.None Hit object off c'way.None Parts damaged// Driver genderMale Driver age29
SkiddingYes Left c'wayLeft c'way offside onto central res. TowebgundedNo Foreign vehicleNot foreign	Hit and RunNo Breath testNegative Journey purposeOther
1 Casualty	

Casualty number1 Casualty classDriver or Rider GenderMale Age29	Car passengerNot a passenger PSV passengerNot a passenger Seat belt usage School pupilOther School
SeveritySlight	Pedestrian location
Vehicle no3	Pedestrian movement
Ped Direction	Roadworker injured

Accident Reference:0050344	Slight	First Road: All	Accident 108 of 119
Date & timeSunday 25, Grid reference607220/29 DistrictBreckland Primary roadA11 Secondary road WeatherRain LightingDark/no 1: Crossing(human)No Human of Crossing(physical)No crossing	7170 ights control wit	hin 50m	Speed limit70 Mph Road typeDual c'way Junction detailUsing private drive or entrance Junction controlGive way sign or uncontrolled Special conditionsNone Carriageway hazardsPrevious accident Number of vehicles3 Number of casualties.2 SurfaceWet
			Did a police

officer attend?

Yes

Accident Description Veh 1 (Car), Going ahead Other from Southwest to Northeast; Veh 2 (Car), Going ahead Other from Southwest to Northeast; Veh 3 (Car), turning right from Northwest to Northeast. Collision Diagram Info: Tail End Collision 2 Wahialaa

3 Vehicles	
Vehicle number1 Other vehicle0 Vehicle classCar Junction locationCleared junction or parked at junctio Restricted location.On main carriageway DirectionSouth west North east ManoeuvresSouth west North east ManoeuvresYes Left c'wayLeft c'way offside onto central res. TowingNo Foreign vehicleNot foreign	First impactOffside Hit object in c'way.Previous accident Hit object off c'way.Central crash barrier Parts damaged// Driver genderMale Driver age
Vehicle number2 Other vehicle3 Vehicle classCar Junction locationCleared junction or parked at junctio Restricted location.On main carriageway DirectionSouth west North east ManoeuvresGoing ahead other SkiddingYes Left c'wayDid not leave c'way TowingNo Foreign vehicleNot foreign	First impactFront Hit object in c'way.None Hit object off c'way.None Parts damaged// Driver genderFemale Driver age44 Hit and RunNo Breath testNegative Journey purposeOther
Vehicle number3 Other vehicle2 Vehicle classCar Junction locationEntering main road Restricted location.On main carriageway DirectionNorth west North east ManoeuvresTurning right SkiddingNo Left c'wayDid not leave c'way TowingNo Foreign vehicleNot foreign	First impactBack Hit object in c'way.None Hit object off c'way.None Parts damaged// Driver genderMale Driver age29 Hit and RunNo Breath testNegative Journey purposeOther
2 Casualties	
Casualty number1 Casualty classDriver or Rider	Car passengerNot a passenger PSV passengerNot a passenger

Casualty classDriver or Rider	PSV passengerNot a passenger
GenderFemale	Seat belt usage
Age	School pupilOther
	School
SeveritySlight	Pedestrian location
Vehicle no2	Pedestrian movement
Ped Direction	Roadworker injured
Casualty number2	Car passengerNot a passenger
Casualty classDriver or Rider	PSV passengerNot a passenger
GenderMale	Seat belt usage
Age	School pupilOther
	School
SeveritySlight	Pedestrian location
Vehicle no3	Pedestrian movement
Ped Direction	Roadworker injured

Accident Reference: T090003	Slight	Junc C572 Silver Bunwell Rd	St/C139 Besthorpe	Rd to Junc	C140	Accident 109 of 119
Date & timeWednesday Grid reference607249/295 DistrictBreckland Primary road Secondary road WeatherFog Mist LightingDaylight Crossing(human)No Human of Crossing(physical)No crossin	593 control with:	in 50m	Speed limit Road type Junction detail Junction control. Special condition Carriageway hazar Number of vehicle Number of casualt Surface	Single Not at  sNone dsNone s2 ies.1		20m of junction
						Did a police officer

attend? Yes

### Accident Description

Veh 1 (Car), Going ahead Other from East to West; Veh 2 (Goods Vehicle >= 7.5T), Going ahead Other from West to East. Collision Diagram Info: Head on Collision

Last. corrision bragram mito. nead on corrision	
2 Vehicles	
Vehicle number1 Other vehicle2 Vehicle classCar Junction locationNot at junction Restricted location.On main carriageway DirectionEast West ManoeuvresGoing ahead other SkiddingYes Left c'wayLeft c'way Offside TowingNo Foreign vehicleNot foreign	First impactFront Hit object in c'way.None Hit object off c'way.None Parts damaged// Driver genderFemale Driver age30 Hit and RunNo Breath testNegative Journey purpose
Vehicle number2 Other vehicle1 Vehicle classGoods > 7.5t Junction locationNot at junction Restricted location.On main carriageway DirectionWest East ManoeuvresGoing ahead other SkiddingYes Left c'wayDid not leave c'way TowingNo Foreign vehicleNot foreign	First impactOffside Hit object in c'way.None Hit object off c'way.None Parts damaged// Driver genderMale Driver age51 Hit and RunNo Breath testNegative Journey purpose
1 Casualty	
Casualty number1 Casualty classDriver or Rider GenderFemale Age	Car passengerNot a passenger PSV passengerNot a passenger Seat belt usage School pupilOther School Pedestrian location Pedestrian movement Roadworker injured

Accident Reference:0056645	Serious	First Road:	A11	Accident 110 of 119
Date & timeSunday 23, Grid reference607250/29 DistrictBreckland Primary roadAll Secondary road WeatherDaylight Crossing(human)No Human of Crossing(physical)No crossing	7160 control with	in 50m		Speed limit70 Mph Road typeDual c'way Junction detailNot at or within 20m of junction Junction control Special conditionsNone Carriageway hazardsNone Number of vehicles3 Number of casualties.2 SurfaceDry
				Did a police

officer attend?

Yes

Accident Description Veh 1 (Car), Going ahead Other from Northeast to Southwest; Veh 2 (Pedal Cycle), Going ahead Other from Northeast to Southwest; Veh 3 (Pedal Cycle), Going ahead Other from Northeast to Southwest.

3 Vehicles	
Vehicle number1 Other vehicle0 Vehicle classCar Junction locationNot at junction Restricted location.On main carriageway DirectionNorth east South west ManoeuvresGoing ahead other SkiddingNo Left c'wayDid not leave c'way TowingNo Foreign vehicleNot foreign	First impactDid not impact Hit object in c'way.None Hit object off c'way.None Parts damaged// Driver genderMale Driver age29 Hit and RunNo Breath testNegative Journey purposeOther
Vehicle number2 Other vehicle0 Vehicle classPedal Cycle Junction locationNot at junction Restricted location.On main carriageway DirectionNorth east South west ManoeuvresGoing ahead other SkiddingNo Left c'wayDid not leave c'way TowingNo Foreign vehicleNot foreign	First impactOffside Hit object in c'way.None Hit object off c'way.None Parts damaged// Driver genderMale Driver age46 Hit and RunNo Breath testNot applicable Journey purposeOther
Vehicle number3 Other vehicle0 Vehicle classPedal Cycle Junction locationNot at junction Restricted location.On main carriageway DirectionNoth east South west ManoeuvresGoing ahead other SkiddingNo Left c'wayDid not leave c'way TowingNo Foreign vehicleNot foreign	First impactOffside Hit object in c'way.None Hit object off c'way.None Parts damaged// Driver genderMale Driver age43 Hit and RunNo Breath testNot applicable Journey purposeOther
2 Casualties	
$C_{2}$ and $L_{1}$ and $L_{2}$	Car passanger Not a passanger

Casualty classDriver or Rider GenderMale Age46 SeveritySerious Vehicle no2	PSV passengerNot a passenger Seat belt usage School pupilOther School Pedestrian location Pedestrian movement
Ped Direction	Roadworker injured
Casualty number2 Casualty classDriver or Rider	Car passengerNot a passenger PSV passengerNot a passenger
Gender	Seat belt usage School pupilOther School

112

Accident Date BETWEEN '01-Jul-2007' AND '30-Jun-2012'

Accident Reference:0063874	Fatal	All Besthorpe 1 Flyover	150 Mtrs S	South of Silver	Street	Accident 111 of 119
Date & timeSunday 18 Grid reference607310/29 DistrictBreckland Primary roadAll Secondary road WeatherFine LightingDark/ligh Crossing(human)No Human Crossing(physical)No crossi	7200 ts not lit control with	.22 <sup>-</sup> nin 50m	Road ty Junctic Junctic Special Carriac Number Number	on control l conditions	Dual c'way Not at or withir None Previous accider 3	20m of junction
						Did a police

officer attend? Yes

Accident Description V1 > South Hits Res. Driver & Pass Get out of Vehh Driver Hit by V2.

3 Vehicles	
Vehicle number1 Other vehicle2 Vehicle classCar Junction locationNot at junction Restricted location.On main carriageway DirectionNorth east South west ManoeuvresGoing ahead other SkiddingYes Left c'wayLeft c'way offside onto central res. <b>Vowéhgunded</b> No Foreign vehicleNot foreign	First impactOffside Hit object in c'way.None Hit object off c'way.Central crash barrier Parts damaged / / Driver genderFemale Driver age24 Hit and RunNo Breath testNot requested Journey purposeCommuting to/from work
Vehicle number2 Other vehicle1 Vehicle classCar Junction locationNot at junction Restricted location.On main carriageway DirectionNorth east South west ManoeuvresGoing ahead other SkiddingYes Left c'wayLeft c'way offside onto central res. TowingNo Foreign vehicleNot foreign	First impactFront Hit object in c'way.Previous accident Hit object off c'way.Central crash barrier Parts damaged// Driver genderMale Driver age44 Hit and RunNo Breath testNegative Journey purposeCommuting to/from work
Vehicle number3 Other vehicle1 Vehicle classMinibus Junction locationNot at junction Restricted location.On main carriageway DirectionNorth east South west ManoeuvresGoing ahead other SkiddingYes Left c'wayDid not leave c'way TowingNo Foreign vehicleNot foreign	First impactNearside Hit object in c'way.Previous accident Hit object off c'way.None Parts damaged// Driver genderMale Driver age34 Hit and RunNo Breath testNegative Journey purposeJourney as part of work
1 Casualty	

Casualty number1	Car passengerNot a passenger
Casualty classDriver or Rider	PSV passengerNot a passenger
GenderFemale	Seat belt usage
Age24	School pupilOther School
SeverityFatal	Pedestrian location
Vehicle no1	Pedestrian movement
Ped Direction	Roadworker injured

Accident Reference:0055445 Slight	First Road: All	Accident 112 of 119
Date & timeTuesday 02/02/2010 1 Grid reference607390/297240 DistrictBreckland Primary roadAll Secondary road WeatherRain LightingDark/no lights Crossing(human)No Human control with Crossing(physical)No crossing facility	hin 50m	Speed limit70 Mph Road typeDual c'way Junction detailNot at or within 20m of junction Junction control Special conditionsNone Carriageway hazardsNone Number of vehicles2 Number of casualties.1 SurfaceWet
		Did a police

officer attend?

Yes

Accident Description Veh 1 (Car), Going ahead Other from Northeast to Southwest; Veh 2 (Car), Going ahead Other from Northeast to Southwest. Collision Diagram Info: Tail End Collision 2 Wahial

2 Vehicles	
Vehicle number1 Other vehicle2 Vehicle classCar Junction locationNot at junction	First impactFront Hit object in c'way.None Hit object off c'way.None
Restricted location.On main carriageway DirectionNorth east South west ManoeuvresGoing ahead other	Parts damaged / / Driver genderMale Driver age67
SkiddingNo Left c'wayDid not leave c'way TowingNo Foreign vehicleNot foreign	Hit and RunNo Breath testNegative Journey purposeOther
Vehicle number2 Other vehicle1 Vehicle classCar Junction locationNot at junction Restricted location.On main carriageway DirectionNorth east South west ManoeuvresGoing ahead other SkiddingNo Left c'wayDid not leave c'way TowingNo Foreign vehicleNot foreign	First impactBack Hit object in c'way.None Hit object off c'way.None Parts damaged / / Driver genderMale Driver age34 Hit and RunNo Breath testNegative Journey purposeCommuting to/from work
1 Casualty	
- Casualty number1 Casualty classDriver or Rider	Car passengerNot a passenger

Casualty numberl	Car passengerNot a passenger
Casualty classDriver or Rider	PSV passengerNot a passenger
GenderMale	Seat belt usage
Age	School pupilOther
	School
SeveritySlight	Pedestrian location
Vehicle no2	Pedestrian movement
Ped Direction	Roadworker injured

### Accident Reference: 48436 Fatal

Date & time......Friday 12/09/2008 00:40 Grid reference.....607491/297308 District.....Breckland Primary road......All Secondary road...... Weather.....Other Lighting......Dark/no lights Crossing(human)....No Human control within 50m Crossing(physical)..No crossing facility within 50m Speed limit......70 Mph Road type.....Dual c'way Junction detail.....Not at or within 20m of junction Junction control.... Special conditions...None Carriageway hazards..Animal in c'way Number of vehicles...1 Number of casualties.2 Surface......Wet

> Did a police officer attend?

Accident 113 of 119

## Accident Description

Veh 1 (Car), Going ahead Other from Northeast to Southwest. Collision Diagram Info: Dog or Animal in Carriageway

1 Vehicle	
Vehicle number1 Other vehicle0 Vehicle classCar Junction locationNot at junction	First impactFront Hit object in c'way.Any animal Hit object off c'way.Tree
Restricted location.On main carriageway DirectionNorth east South west ManoeuvresGoing ahead other SkiddingYes & Overturned	Parts damaged / / Driver genderMale Driver age23
Left c'wayLeft c'way straight ahead at junction TowingNo Foreign vehicleNot foreign	Hit and RunNo Breath testNegative Journey purpose
2 Casualties	
Casualty number1 Casualty classPassenger GenderMale Age	Car passengerFront seat passenger PSV passengerNot a passenger Seat belt usage School pupilOther School Pedestrian location
Vehicle no1 Ped Direction	Pedestrian movement Roadworker injured
Casualty number2 Casualty classDriver or Rider GenderMale Age23	Car passengerNot a passenger PSV passengerNot a passenger Seat belt usage School pupilOther School
SeveritySlight Vehicle no1 Ped Direction	Pedestrian location Pedestrian movement Roadworker injured

Accident Reference:0063541 Slight Norwich Road First Road: C572, Second Road: C778 Accident 114 of 119

Date & timeThursday 17/11/2011 16:48	Speed limit30 Mph
Grid reference607579/297592	Road typeSingle c'way
DistrictSouth Norfolk	Junction detailT or Staggered junction
Primary roadC572	Junction controlGive way sign or uncontrolled
Secondary roadC778	Special conditionsNone
WeatherFine	Carriageway hazardsNone
LightingDark/no lights	Number of vehicles2
Crossing(human)No Human control within 50m	Number of casualties.2
Crossing (physical)No crossing facility within 50m	SurfaceDry Did a police

officer attend?

Yes

### Accident Description

Veh 1 (Car), turning left from Northwest to Northeast; Veh 2 (Goods Vehicle >= 7.5T), Going ahead Other from Northeast to Southwest.

2 Vehicles	
Vehicle number1 Other vehicle2 Vehicle classCar Junction locationEntering main road Restricted location.On main carriageway DirectionNorth west North east ManoeuvresTurning left SkiddingNo Left c'wayDid not leave c'way TowingNo Foreign vehicleNot foreign	First impactFront Hit object in c'way.None Hit object off c'way.None Parts damaged// Driver genderFemale Driver age76 Hit and RunNo Breath testNegative Journey purposeOther
Vehicle number2 Other vehicle1 Vehicle classGoods > 7.5t Junction locationMid junction Restricted location.On main carriageway DirectionNorth east South west ManoeuvresGoing ahead other SkiddingNo Left c'wayDid not leave c'way TowingArticulated veh. Foreign vehicleNot foreign	First impactOffside Hit object in c'way.None Hit object off c'way.None Parts damaged/ / Driver genderMale Driver age45 Hit and RunNo Breath testNegative Journey purposeJourney as part of work
2 Casualties	
Casualty number1 Casualty classDriver or Rider Gender	Car passengerNot a passenger PSV passengerNot a passenger Seat belt usage School pupilOther School Pedestrian location Pedestrian movement Roadworker injured

Car passenger.....Front seat passenger

PSV passenger.....Not a passenger

Seat belt usage.....

Pedestrian location.. Pedestrian movement..

Roadworker injured...

School pupil.....Other School .....

Severity.....Slight Vehicle no.....1 Ped Direction.....

### Accident Reference: 42128 Fatal

Grid reference607688/297453 DistrictBreckland Primary roadAll Secondary road WeatherRain LightingDaylight Crossing(human)No Human control within 50m	Speed limit70 Mph Road typeDual c'way Junction detailNot at or within 20m of junction Junction control Special conditionsNone Carriageway hazardsNone Number of vehicles1 Number of casualties.2 SurfaceWet
--	---

Did a police officer attend?

Accident 115 of 119

Accident Description Veh 1 (Car), Going ahead Other from Southwest to Northeast. Collision Diagram Info: Losing Control - Collision with Object or Street Furniture

1 Vehicle	
Vehicle number1	
Other vehicle0	First impactFront
Vehicle classCar	Hit object in c'wayNone
Junction locationNot at junction	Hit object off c'way.Road sign or signal
Restricted location.On main carriageway	Parts damaged / /
DirectionSouth west North east	Driver genderMale
ManoeuvresGoing ahead other	Driver age34
SkiddingYes	
Left c'wayLeft c'way near-side	Hit and RunNo
TowingNo	Breath testNot requested
Foreign vehicleNot foreign	Journey purpose
2 Casualties	
Casualty number1	Car passengerNot a passenger
Casualty classDriver or Rider	PSV passengerNot a passenger
Gender	Seat belt usage
Age	School pupilOther
5	School
SeverityFatal	Pedestrian location
Vehicle no1	Pedestrian movement
Ped Direction	Roadworker injured
Casualty number2	Car passengerFront seat passenger
Casualty classPassenger	PSV passengerNot a passenger
GenderMale	Seat belt usage
Age	School pupilOther
	School
SeveritySlight	Pedestrian location
Vehicle no1	Pedestrian movement
Ped Direction	Roadworker injured

Accident Reference: T080257	Slight	First Road: All	Accident 116 of 119
Date & timeTuesday 2 Grid reference607740/29 DistrictBreckland Primary roadAll Secondary road WeatherDaylight Crossing(human)No Human Crossing(physical)No crossi	7470 control wit	hin 50m	Speed limit
			Did a police

officer attend?

Yes

### Accident Description

Veh 1 (Car), Going ahead Other from Northeast to Southwest; Veh 2 (Car), Going ahead Other from Northeast to Southwest. Collision Diagram Info: Tail End Collision

2 Vehicles	
Vehicle number1 Other vehicle2 Vehicle classCar Junction locationNot at junction Restricted location.On main carriageway DirectionNorth east South west ManoeuvresGoing ahead other SkiddingNo Left c'wayDid not leave c'way TowingNo Foreign vehicleNot foreign	First impactFront Hit object in c'way.None Hit object off c'way.None Parts damaged// Driver genderFemale Driver age50 Hit and RunNo Breath testNegative Journey purposeOther
Vehicle number2 Other vehicle1 Vehicle classCar Junction locationNot at junction Restricted location.On main carriageway DirectionNorth east South west ManoeuvresGoing ahead other SkiddingNo Left c'wayDid not leave c'way TowingNo Foreign vehicleNot foreign	First impactBack Hit object in c'way.None Hit object off c'way.None Parts damaged// Driver genderNot known Driver age1 Hit and RunNo Breath testNegative Journey purposeOther
1 Casualty	
Casualty number1 Casualty classPassenger GenderMale Age19 SeveritySlight Vehicle no1 Ped Direction	Car passengerFront seat passenger PSV passengerNot a passenger Seat belt usage School pupilOther School Pedestrian location. Pedestrian movement Roadworker injured

SeveritySlight	
Vehicle no1	
Ped Direction	

### Accident Reference: T080023 Slight

Date & timeThursday 24/01/2008 19:55	Speed limit70 Mph
Grid reference607791/297518	Road typeDual c'way
DistrictBreckland	Junction detailNot at or within 20m of junction
Primary roadA11	Junction control
Secondary road	Special conditionsNone
WeatherFine	Carriageway hazards.None
LightingDark/no lights	Number of vehicles2
Crossing(human)No Human control within 50m	Number of casualties.2
Crossing(human)No Human control within 50m	Number of casualties.2
Crossing(physical)No crossing facility within 50m	SurfaceDry

Did a police officer attend?

Yes

Accident 117 of 119

Accident Description Veh 1 (Car), Going ahead Other from Southwest to Northeast; Veh 2 (Car), Going ahead Other from Southwest to Northeast. Collision Diagram Info: Tail End Collision

2 Vehicles	
Vehicle number1 Other vehicle2 Vehicle classCar Junction locationNot at junction Restricted location.On main carriageway DirectionSouth west North east ManoeuvresGoing ahead other SkiddingOverturned Left c'wayLeft c'way offside onto central res. TowebgundedNo Foreign vehicleNot foreign	First impactFront Hit object in c'way.None Hit object off c'way.None Parts damaged// Driver genderMale Driver age33 Hit and RunNo Breath testPositive Journey purpose
Vehicle number2 Other vehicle1 Vehicle classCar Junction locationNot at junction Restricted location.On main carriageway DirectionSouth west North east ManoeuvresGoing ahead other SkiddingNo Left c'wayDid not leave c'way TowingNo Foreign vehicleNot foreign	First impactBack Hit object in c'way.None Hit object off c'way.None Parts damaged// Driver genderMale Driver age47 Hit and RunNo Breath testNegative Journey purpose
2 Casualties	
Casualty number1 Casualty classDriver or Rider	Car passengerNot a passenger PSV passengerNot a passenger

casuarcy manager	car passenger								
Casualty classDriver or Rider	PSV passengerNot a passenger								
GenderMale	Seat belt usage								
Age	School pupilOther								
	School								
SeveritySlight	Pedestrian location								
Vehicle no1	Pedestrian movement								
Ped Direction	Roadworker injured								
Casualty number2	Car passengerFront seat passenger								
Casualty classPassenger	PSV passengerNot a passenger								
GenderMale	Seat belt usage								
Age	School pupilOther								
	School								
SeveritySlight	Pedestrian location								
Vehicle no1	Pedestrian movement								
Ped Direction	Roadworker injured								

Accident Reference:0059618	Slight	Bunwell Road First Road: C139	Accident 118 of 119
----------------------------	--------	-------------------------------	---------------------

Date & timeSunday 09/01/2011 08:45 Grid reference607892/295566	Speed limit
DistrictBreckland	Junction detailNot at or within 20m of junction
Primary roadC139	Junction control
Secondary road	Special conditionsNone
WeatherOther	Carriageway hazardsNone
LightingDaylight	Number of vehicles2
Crossing(human)No Human control within 50m	Number of casualties.1
Crossing(physical)No crossing facility within 50m	SurfaceIce

Did a police officer attend? No - reported over the counter

Accident Description Veh 1 (Car), Going ahead left Hand Bend from Southeast to Southwest; Veh 2 (Car), Going ahead right Hand Bend from Southwest to Southeast.

2 Vehicles	
Vehicle number1 Other vehicle2 Vehicle classCar Junction locationNot at junction	First impactFront Hit object in c'way.None Hit object off c'way.None
Restricted location.On main carriageway DirectionSouth east South west ManoeuvresGoing ahead left hand bend SkiddingYes	Parts damaged / / Driver genderMale Driver age22
Left c'wayDid not leave c'way TowingNo Foreign vehicleNot foreign	Hit and RunNo Breath testNot requested Journey purposeOther
Vehicle number2 Other vehicle1 Vehicle classCar Junction locationNot at junction	First impactFront Hit object in c'way.None Hit object off c'way.None
Restricted location.On main carriageway DirectionSouth west South east ManoeuvresGoing ahead right hand bend SkiddingYes	Parts damaged / / Driver genderMale Driver age22
Left c'way TowingNo Foreign vehicleNot foreign	Hit and RunNo Breath testNot requested Journey purposeOther
1 Casualty	
Casualty number1	Car passengerNot a passenger

Casualty numberl	Car passengerNot a passenger
Casualty classDriver or Rider	PSV passengerNot a passenger
GenderMale	Seat belt usage
Age22	School pupilOther
	School
SeveritySlight	Pedestrian location
Vehicle no2	Pedestrian movement
Ped Direction	Roadworker injured

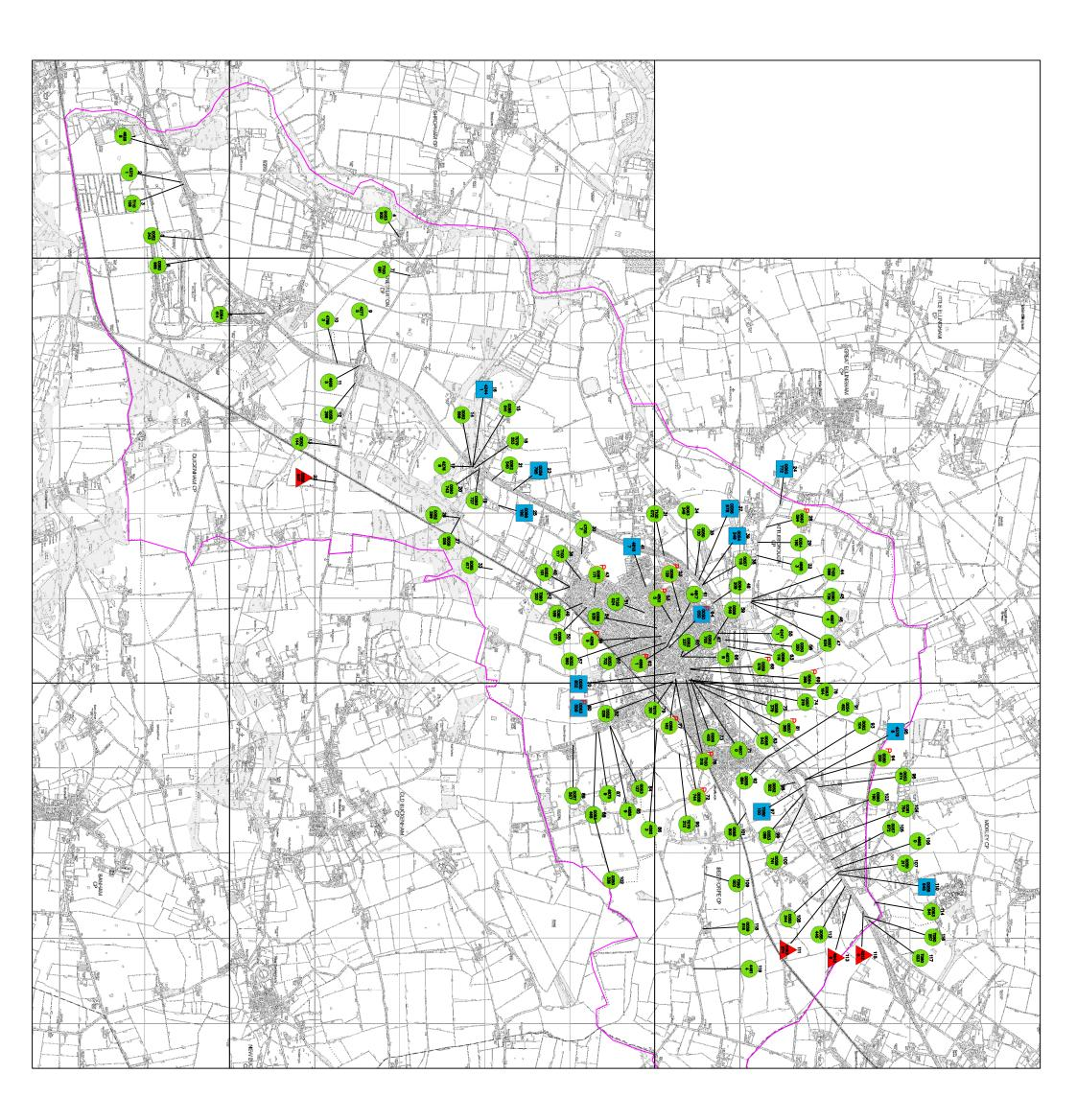
Accident Reference:44614	Slight	Junc C572 Silver Bunwell Rd	St/C139 Besthorpe	Rd to Junc	C140	Accident 119 of 119
Date & timeTuesday 11 Grid reference608359/295 DistrictBreckland Primary roadC139 Secondary road WeatherFine LightingDark/no li Crossing(human)No Human c Crossing(physical)No crossing	461 ghts control with	in 50m	Speed limit Road type Junction detail Junction control. Special condition Carriageway hazar Number of vehicle Number of casualt Surface	Single Not at  dsNone ds1 ies.1	-	20m of junction
						Did a police officer

attend? Yes

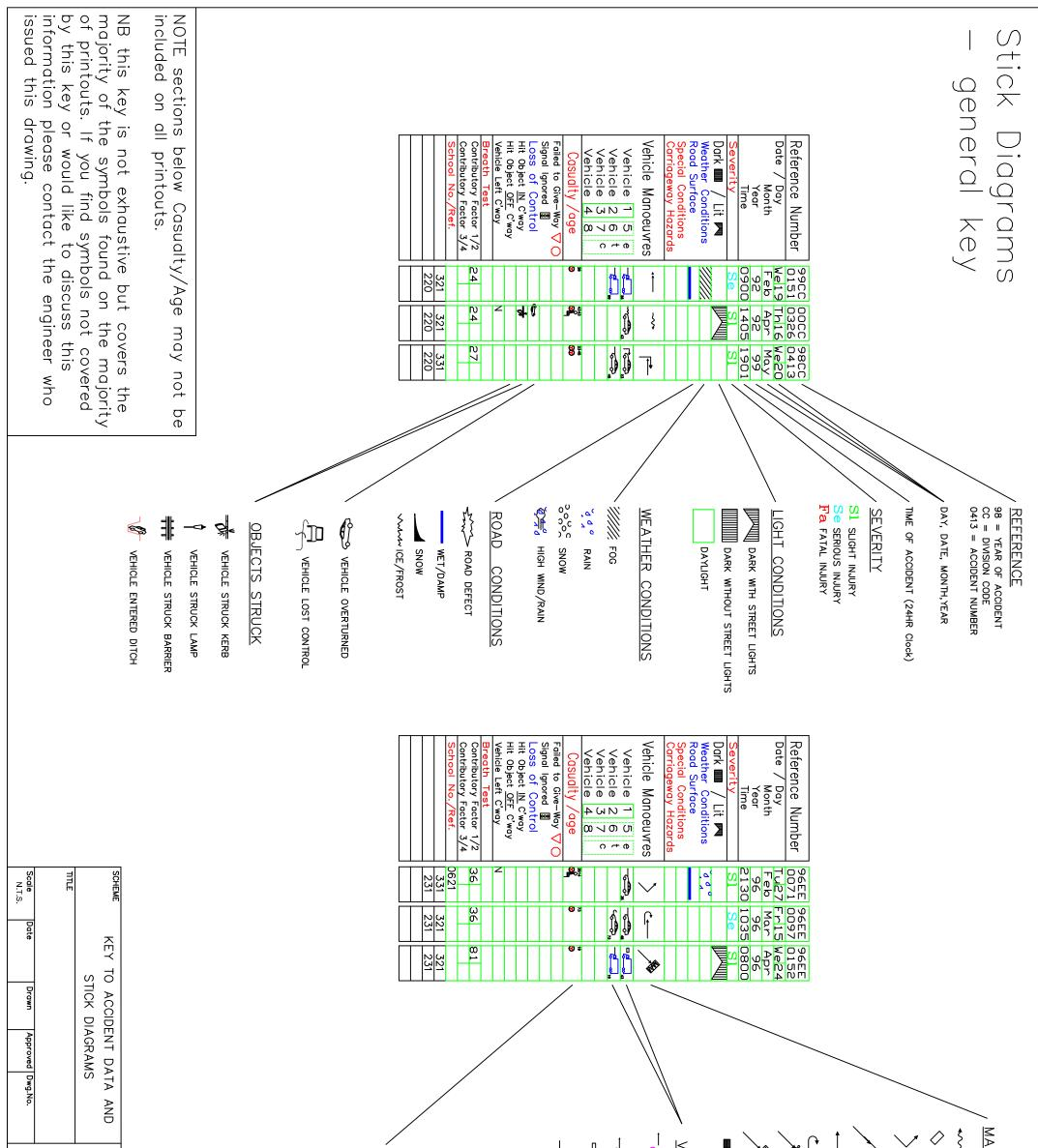
Accident Description Veh 1 (Car), Going ahead Other from East to West. Collision Diagram Info: Losing Control

1 Vehicle							
Vehicle number1 Other vehicle0 Vehicle classCar Junction locationNot at junction Restricted location.On main carriageway DirectionEast West ManoeuvresGoing ahead other SkiddingYes & Overturned Left c'wayLeft c'way offside and rebounded TowingNo Foreign vehicleNot foreign	First impactFront Hit object in c'way.Kerb Hit object off c'way.None Parts damaged// Driver genderMale Driver age32 Hit and RunNo Breath testNegative Journey purpose						
1 Casualty							
Casualty number1 Casualty classDriver or Rider GenderMale Age32 SeveritySlight Vehicle no1 Ped Direction	Car passengerNot a passenger PSV passengerNot a passenger Seat belt usage School pupilOther School Pedestrian location Pedestrian movement Roadworker injured						

121



	Falled to Give-Way Vehicle Left Cway Nence the test of test	ା <u>ଟ</u> ଜେଜେଜେଜେ <mark>ଜେ</mark> ୁର୍ଦ୍ଦ ∎ ଏ	Reference Nu Date / Day Year Time
			mber
			8 43 210 210 2008 2008 2008 2008 2008 2008 2
			20 We17 20 We17 20 We17 20 72 106 20 20 20 20 20 20 20 20 20 20 20 20 20
	Image: Second state     Image: Second state     Image: Second state     Image: Second state       Image: Second state     Image: Second state     Image: Second state     Image: Second state       Image: Second state     Image: Second state     Image: Second state     Image: Second state       Image: Second state     Image: Second state     Image: Second state     Image: Second state       Image: Second state     Image: Second state     Image: Second state     Image: Second state       Image: Second state     Image: Second state     Image: Second state     Image: Second state       Image: Second state     Image: Second state     Image: Second state     Image: Second state       Image: Second state     Image: Second state     Image: Second state     Image: Second state       Image: Second state     Image: Second state     Image: Second state     Image: Second state       Image: Second state     Image: Second state     Image: Second state     Image: Second state       Image: Second state     Image: Second state     Image: Second state     Image: Second state       Image: Second state     Image: Second state     Image: Second state     Image: Second state       Image: Second state     Image: Second state     Image: Second state     Image: Second state       Image: Second state     Image: Second state     Image: Second state     Image: Second state		4 9005.3 900 Sol17 Oct 2009 2308
			5 343 20052 2009 2009 2009 2009 2009 2009 200
			8 0 0064 11 We25 0 2012 1858
			9 4277 5 Sa18 Aug 2007 1125
			10 10 1799 1799 1799 1005 1005 138 1008 100 10 10 10 10 10 10 10 10 1
			1 12 06 0055 06 0055 04 Th2 08 201 08 201 08 201 1721
		ment 1 X	13 0052 144 Fr05 2009 1555
			14 0062 569 We[31 Aug 2011 1830
			15 065 041 042 012 012 012 012 17 012 17 012 17 012 17
		AN / / /	
			18 T070 253 Tu16 Oct 2007 1440
			19 0060 737 Th31 Mar 2011 2011 2011 2011 2011
			720060 135
	Signal in Contribute Loss of Contribute Co	Faired Carried Vehic Vehic Vehic Vehic	Refe
	등록주위원회원 (#월        -	suditicie de suite de	
	nored III Control	<pre>/ Lit ▼ arer Conditions a Conditions geway Hazar icle 1.5 icle 2.6 icle 3.7 icle 3.7 icle 4.8 icle 4.8 icle 4.8 icle 4.8 icle 5.6 icle 4.8 icle 5.6 ic</pre>	rence Numb / Day Month Time Time
			nce Number Day Month Time Time
	$ \begin{array}{ c c c c c c c c c c c c c c c c c c c$		61         62           nce         4817         4555           Day         4817         4555           Month         Frigger         500           Year         2008         2008           Time         1600         1125           Saverity         51         51
	Image: Section of the section of th		61         62         63           nce         Number         4817         4555         0066           Day         Fr/2         1         116         Fr/15           Month         2008         2008         2012           Time         1600         1125         0845
	Image: Section of the section of th		61         52         63         64           nce         Number         4817         4555         0066         0050           Day         Frig         53         64         100         0050           Month         Frig         53         64         116         0050           Year         1600         2008         2012         2008           Time         1600         2012         2008         2012         2008           Saverity         C         2
	Image: Section of the section of th		61         62         63         64         65           nce         Number         4817         4555         0066         0050         0062           Day         Fr12         Sq16         Fr15         Tu30         Fr22         Fr15         Tu30         Fr22           Month         Aug         Feb         Jun         Dec         Jul         Trans           Year         1600         1125         0845         1250         1700           Supritiv         S         S         S         S         1700
			61         62         63         64         65         66         67           nce         Number         4817         4555         0066         0050         0062         4873         0062           Day         Fr/2 2         Sd16         Fr/16         0000         Fr/2 2         Wei 2         Fr/16           Month         Aug         Feb         Jun         Dec         Jul         Sep         Sep           Time         1600         2008         2012         2008         2011         2008         2011           Time         1600         1125         0845         1255         1700         1749         0900
			61         62         63         64         65         66         67         68           nce         Number         4817         4555         0066         0050         0062         4873         0062         0059           Day         Fr12         54         Fr15         0060         0227         8         578         578           Month         Fr122         Sd16         Fr156         Tu30         Fr222         8         578         578         578           Year         2008         2008         2012         2008         2011         2008         2011         2008         2011         2008         2011         2008         2011         2010
			61         62         63         64         65         66         67         68         69           nce         Number         4817         4555         0066         0050         0062         4873         0062         0059         0064           Day         Fr12         516         Fr155         TU30         Fr22         84         Fr165         TU30         Fr25         166         Fr165         TU30         Fr25         166         Fr165         TU30         Fr25         166         Fr165         TU30         Sep         Sep         Jun         Sep         Jun         Sep         Jun         Sep         Jun         Jun         Sep         Jun         Jun         Sep         Jun         Jun         Jun         Sep         Jun         Jun
			61         62         63         64         65         66         67         68         69         70           nce         Number         4817         4555         0066         0050         0062         4873         0062         0050         0064         0050           Day         Fr22         Sd         F         116         000         Fr22         We2         Fr16         Tr16         57         68         0050         0064         0050         0064         0050         0064         0050         57         58         68         67         68         0050         0064         0050         57         58         68         67         68         0050         0064         0050         0050         57         58         68         67         68         69         0050         57         58         68         67         68         6050         0050         57         58         68         69         0050         57         58         68         57         68         68         57         68         68         57         58         68         57         68         57         58         56         57         50
			61         52         63         64         65         66         67         68         69         70         72           nce         Number         4817         4555         0066         0050         0062         4873         0052         0053         0064         0050         4907         0058           Day         Frids         Frids         Frids         116         0050         Frids         78         78         72         74         72         74         72         74
70063         0056         1100         70           0063         0056         1100         1100         1000           0051         20011         2010         20010         20010         20010           0053         20021         2010         20010         20010         20010         20010         20010         20010         20010         20010         20010         20010         20010         20010         20001         20011         20			61         62         63         64         65         66         67         68         69         70         71         72         73           nce         Number         4817         4555         0066         0050         0062         4873         0062         0053         0064         0050         4907         0058         0056           Day         Fright         116         100         Fright         1300         Fright         710         72         73           Day         Fright         145         0066         0050         0062         4873         0062         0053         0064         0050         4907         0058         0056           Day         Fright         1300         Fright         1300         Fright         716         717         72         73           Time         2008         2012         2008         2011         2008         2011         2010         2012         2008         2010         2010         2010         2010         2010         2010         2010         2010         2010         2010         2010         2010         2010         2010         2010         2010         2010 <t< td=""></t<>
			61         62         63         64         65         66         67         68         69         70         71         72         73         74           nce         Number         4817         4555         0066         00052         4873         0052         0053         0064         0050         4907         0058         0056         0057           Day         Fright         116         51         1130         622         Weith         74         72         73         74           Month         Aug         Feb         Jun         Dec         Jul         Sep         Feb         Jen         520         74         488         70         71         72         73         74           Time         Fride         54         51         56
			61         62         63         64         65         66         67         68         69         70         71         72         73         74         75         76           nce         Number         4817         4555         0066         0050         0062         4873         0062         0059         0064         0050         4907         0058         0056         0057         0058         0063         0063         4907         0058         0057         0058         0063         0064         0050         0054         4907         0058         0057         0058         0063         0063         144         145         145         145         145         145         145         145         145         145         145
			61       62       63       64       65       66       67       68       69       70       71       72       73       74       75       76       77         nce       Number       4817       4555       0066       0050       0062       4873       0062       0059       0064       0050       4907       0058       00556       0053       0056       0053       0056       0057       0058       0056       0057       0058       0053       0056       0057       0058       0053       0056       0057       0058       0056       0057       0058       0056       0057       0058       0056       0057       0058       0056       0057       0058       0053       0056       0057       0058       0056       0057       0058       0056       0057       0058       0056       0057       0058       0056       0057       0058       0056       0057       0058       0056       0057       0058       0056       0057       0058       0056       0057       0058       0058       0056       0057       0058       0058       0057       0058       0057       0058       0057       0058       0057       105
			61         62         63         64         65         66         67         68         69         70         71         72         73         74         75         76         77         78           nce         Number         4817         4555         0066         0050         0062         4873         0053         0054         0053         4907         0058         0056         0057         0058         0056         0057         0058         0053         0057         0058         0053         0056         0056         1100           Day         Frid2         54         Frid5         Tu30         5722         Weig         576         71         72         73         74         75         76         170           Month         Frid2         54         Frid5         Tu30         5722         Weig         576         Tu30         572         14         1020         2014         2018         2033         512         144         100         114         1024         144         1014         1014         1014         1014         1014         1014         1014         1014         1014         1014         1014         1014
			61       62       63       64       65       66       67       68       69       70       71       72       73       74       75       76       77       78       79         nce       Number       4817       4555       0066       0050       0062       4873       0062       0050       0064       0050       4907       0058       0056       0053       0056       7100       1700

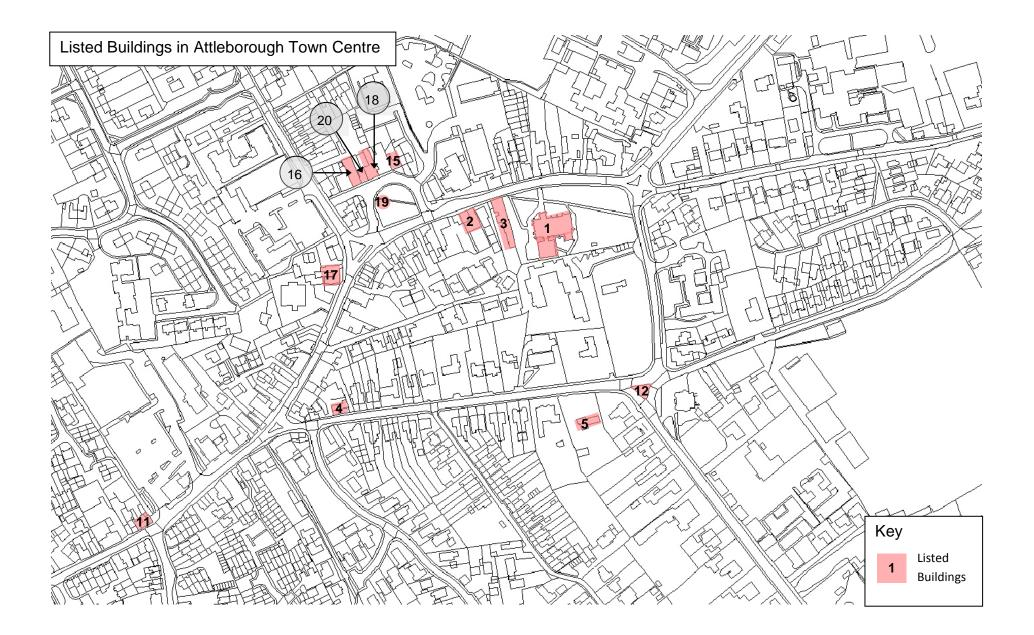


 $\Diamond$ 

Ş

	>}₀ ಜ				<u>CASUALTY</u>	PEL	PSV	₩ 13 P/C	66 LGV	<b>□ <mark>/</mark> — —</b> 43 нс\	6-0-35 CAF		VEHICLES	PARKED VEH		- SINGLE VEHICLE	REAR SHUNT	VEHICLE TURNING LEFT	- VEHICLE LUSS OF CO		
PEDESTRIAN WITH AGE (child)	PEDESTRIAN WITH AGE	PEDESTRIAN WITH AGE (reduced agility)	PASSENGER WITH AGE	DRIVER WITH AGE		PEDESTRIAN (from offside)	V WITH AGE OF DRIVER	C WITH AGE OF DRIVER	V MITH AGE OF DRIVER	HCV WITH AGE OF DRIVER	CAR WITH AGE OF DRIVER	MOTOR CYCLE WITH AGE OF RIDER		VEHICLE	STRIKING PEDESTRIAN	LE		NING LEFT	VEHICLE	2	

Appendix K – Listed Buildings in Attleborough



## Heritage Listed Buildings in Attleborough

Reference	Name of Listed Building	Description
	Church Of The Assumption (Church of St Mary), Church Street (south	
1	side)	Grade I
2	Stebbings Ironmongers and Cockings Limited, Church Street (south side)	Grade II
3	The Griffin Hotel, Church Street (south side)	Grade II
4	Homestead, Connaught Road (north side)	Grade II
5	The Thatched Cottage, Connaught Road	Grade II
6	Grange Farmhouse, Deopham Road	Grade II
7	Dovecote 30 Metres East Of Attleborough Lodge, Ellingham Road	Grade II
8	Barn 15 Metres North East Of Potmere Farmhouse, Haverscroft Street	Grade II
9	Barn 25 Metres North East Of Potmere Farmhouse, Haverscroft Street	Grade II
10	Potmere Farmhouse, Haverscroft Street	Grade II
11	F And T King (Antiques), High Street (north side)	Grade II
12	Pillar, Junction Of Station Road	Grade II
13	White Lodge Inn, London Road	Grade II
14	1 And 2 Prospect Avenue (west side)	Grade II
15	Bank Cottage, 1 Queens Square (north side)	Grade II
16	A E Bush, Queens Square (north side)	Grade II
17	Cyprus House, Queens Square (west side)	Grade II
18	The Doric Restaurant, Queens Square (north side)	Grade II
19	Village Pump, Queens Square	Grade II
20	White House, Queens Square (north side)	Grade II
21	Lushers Cottage, Whitehorse Lane	Grade II
22	Attleborough Hall, Wymondham Road	Grade II*
23	Moat Wall At Attleborough Hall, Wymondham Road	Grade II*
24	Barn 25 Metres South East Of West Farmhouse, Carvers Lane	Grade II
25	Borough Farmhouse	Grade II
26	Corner Farmhouse	Grade II
27	Cottage 50 Metres North North East Of Attleborough Hall	Grade II
28	West Farmhouse, Carvers Lane	Grade II

There are three types of listed status for buildings in England and Wales:

- Grade I: buildings of exceptional interest
  Grade II\*: particularly important buildings of more than special interest
  Grade II: buildings that are of special interest, warranting every effort to preserve them

1. Church Of The Assumption (Church of St Mary), Church Street (south side)



2. Stebbings Ironmongers and Cockings Limited, Church Street (south side)



3. The Griffin Hotel, Church Street (south side)



4. The Homestead, Connaught Road (north side)



5. The Thatched Cottage, Connaught Road (south side)



6. Grange Farmhouse, Deopham Road



7. Dovecote 30 Metres East Of Attleborough Lodge, Ellingham Road



8. Barn 15 Metres North East Of Potmere Farmhouse, Haverscroft Street



9. Barn 25 Metres North East Of Potmere Farmhouse, Haverscroft Street



10. Potmere Farmhouse, Haverscroft Street



11. F And T King (Antiques), High Street (north side)



12. Pillar, Junction Of Station Road



13. White Lodge Inn, London Road



14. 1 And 2 Prospect Avenue (west side)



## 15. Bank Cottage, 1 Queens Square (north side)



16. A E Bush, Queens Square (north side)



17. Cyprus House, Queens Square (west side)



18. The Doric Restaurant, Queens Square (north side)



## 19. Village Pump, Queens Square



20. White House, Queens Square (north side)



21. Lushers Cottage, Whitehorse Lane



23. Moat Wall At Attleborough Hall, Wymondham Road



22. Attleborough Hall, Wymondham Road



24. Barn 25 Metres South East Of West Farmhouse, Carvers Lane



## 25. Borough Farmhouse



## 27. Cottage 50 Metres North East Of Attleborough Hall



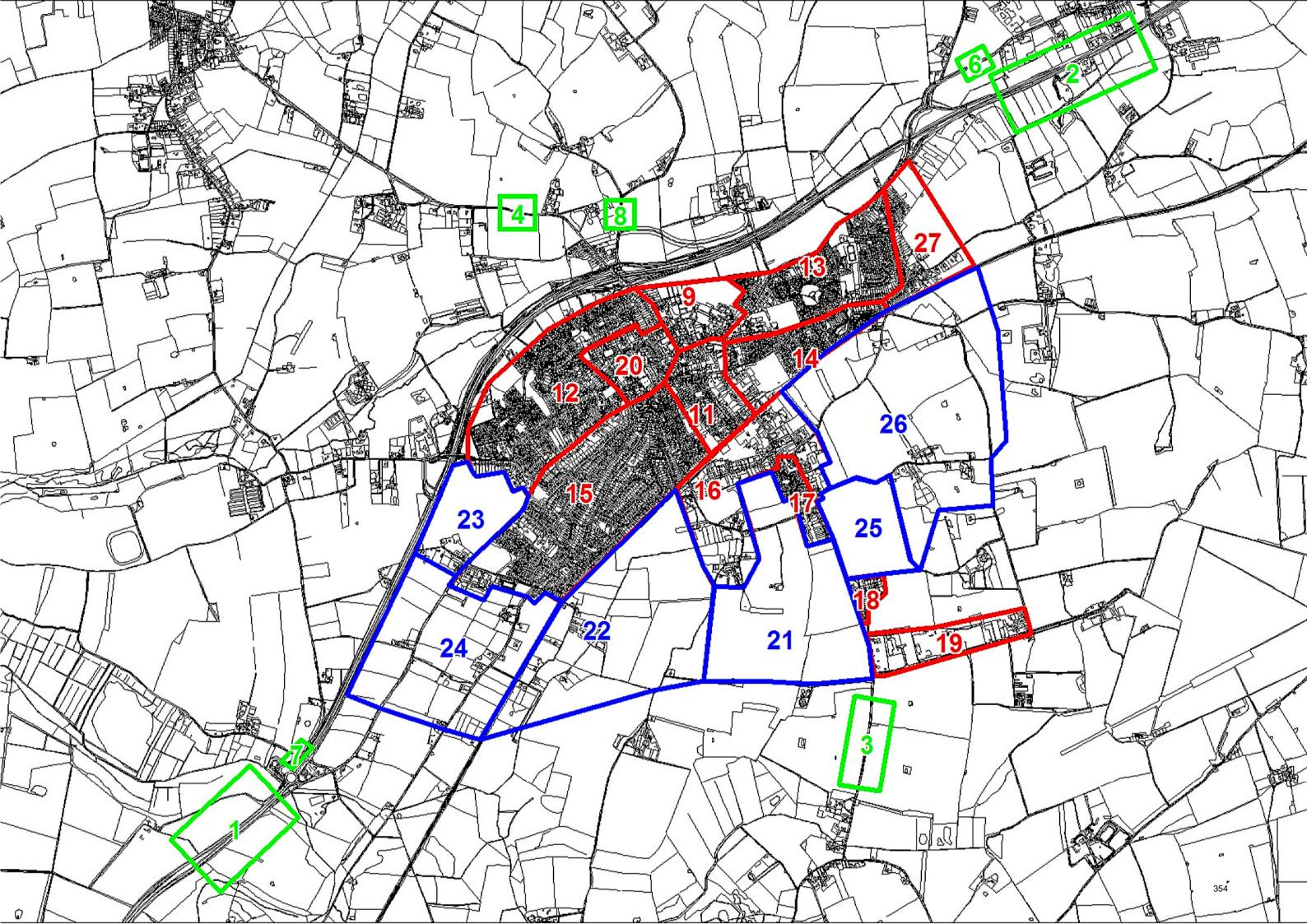
26. Corner Farmhouse



28. West Farmhouse, Carvers Lane



# Appendix L – Zone Structure





# Appendix M – Calibration Results

Attleborough Transport Study PARAMICS MODELS - AM CALIBRATION RESULTS

Junction	Movement	A Node	B Node	C Node	D Node	Observed	Modelled	Diff	% Diff	GEH	Within 15%	Within 25%	Within 50%	GEH 5.0	GEH 7.0	GEH 10.0
	Church Street Straight on	1	0	0	8	793	767	-26	-3%	0.9	OK	OK	OK	OK	OK	OK
	Town Centre Car Park Left turn to Church Street	5	0	0	8	171	145	-26	-15%	2.1	OK	OK	OK	OK	OK	OK
Church Street / Exchange Street / Queens Road	Queens Road to Church Street Queens Road to Town Centre Carpark	341 340	1 2	1	0 192	211 183	186 252	-25 69	-12% 38%	1.8 4.7	OK OK	OK OK	OK OK	OK OK	OK OK	OK OK
	Exchange Street Strainght on to Church Street	45	3	3	339	901	765	-136	-15%	4.7	Failed	OK	OK	OK	OK	OK
	Exchange Street left turn to Queens Road	45	3	3	340	282	252	-31	-11%	1.9	OK	OK	OK	OK	OK	OK
	Church Street straight on to Besthorpe Road	9	10	10	13	117	103	-15	-13%	1.4	ОК	ОК	ОК	OK	ОК	ОК
Norwich Road / Besthorne Road / Surrogate Street / Church	Church Street right turn to Connaught Road	9	10	10	12	522	443	-79	-15%	3.6	ОК	ОК	OK	OK	ОК	OK
	Norwich Road left turn to Besthorpe Road	11	10	10	13	14	12	-2	-13%	0.5	ОК	ОК	OK	OK	ОК	OK
Street	Norwich Road straight on to Surrogate Street	11	10	10	12	401	468	67	17%	3.2	OK	OK	OK	OK	OK	OK
	Church Street left to Norwich Road	9 70	11	11 11	70 10	329 416	368	39 65	12%	2.1	OK OK	OK	OK OK	OK OK	OK	OK
	Norwich Road to start of Surrogate Street Besthorpe Road left turn to Surrogate Street	13	11 12	11	288	416	481 44	0	16% 0%	3.1 0.0	OK	OK OK	OK	OK	OK OK	OK OK
	Surrogate Street left turn to Thieves Lane	288	12	12	170	23	24	0	0%	0.0	OK	OK	OK	OK	OK	OK
	Surrogate Street to Station Road	288	19	19	21	428	513	85	20%	3.9	OK	OK	OK	OK	OK	OK
Surrogate Street / Theives Lane /Station Road / Connaught		288	19	19	20	516	417	-99	-19%	4.6	OK	OK	OK	OK	OK	ОК
Road	Thieves Lane to Station Road	170	19	19	21	138	94	-44	-32%	4.1	OK	OK	OK	OK	OK	OK
	Thieves Lane to Connaught Road	170	19	19	20	27	48	21	79%	3.5	OK	OK	OK	OK	OK	ОК
	Station Road left turn to Connaught Road	21	20	20	53	345	396	51	15%	2.6	OK	OK	OK	OK	OK	OK
Each an an Charact / Community Decid / Wink Charact	High Street straight on to Exchange Street	47	156	156	46	520	505	-14	-3%	0.6	OK	OK	OK	OK	OK	OK
Exchange Street / Connaught Road / High Street	Connaught Road righ turn to Exchange Street Connaught Road to High Street	155 155	156 47	156 47	46 52	566 345	509 324	-57 -22	-10% -6%	2.4	OK OK	OK OK	OK OK	OK OK	OK OK	OK OK
	Norwich Road straight on to Norwich Road over A11	191z	72	72	269	303	344	41	14%	2.3	OK	OK	OK	OK	OK	OK
	Norwich Road straight on to Norwich Road from over A11	269	72	72	191z	141	142	41	0%	0.1	OK	OK	OK	OK	OK	OK
Norwich Road / A11 Off-slip	A11 off-slip right turn to Norwich Road over A11	205	72	72	269	6	7	1	11%	0.3	OK	OK	OK	OK	OK	OK
	A11 off-slip left turn to Norwich Road	271	72	72	191z	240	282	42	18%	2.6	OK	OK	OK	OK	OK	OK
	Norwich Road straight on to A11 on-slip	75	74	74	268	227	231	4	2%	0.3	ОК	ОК	ОК	OK	ОК	ОК
Newviels Deed (Newviels Deed	Norwich Road left turn to Norwich Road	75	74	74	76	83	120	37	45%	3.7	ОК	ОК	OK	OK	OK	ОК
Norwich Road / Norwich Road	Norwich Road right turn to A11 on slip	76	74	74	268	12	19	7	53%	1.7	ОК	ОК	OK	OK	ОК	OK
	Norwich Road right turn to Norwich Road over A11	76	74	74	75	141	142	1	1%	0.1	ОК	ОК	OK	OK	ОК	ОК
	Blackthorn Road right turn to A11 on-slip	298	80	80	296	133	85	-48	-36%	4.6	OK	OK	OK	OK	OK	OK
A11 On-slip / Blackthorn Road	Blackthorn Road left turn to A11 on-slip	298	80	80	299	100	18	-82	-82%	10.7	OK	OK	OK	Failed	Failed	Failed
	All on-slip left turn to Blackthorn Road	296	80	80	298	27	10	-17	-62%	3.9	OK	OK	OK	OK	OK	OK
	A11 on-slip straight on to A11 on-slip A11 on-slip left turn to B1077 Queens Road	296 296	80	80 295	299 84	102 40	115 36	-4	13%	1.2	OK OK	OK	OK OK	OK OK	OK OK	OK OK
	A11 on-slip left turn to B1077 Northbound	296	295 295	295	168	93	49	-4	-10% -47%	0.6 5.2	OK	OK OK	OK	Failed	OK	OK
	B1077 Queens Road left turn to A11 on-slip	165	84	84	296	35	22	-13	-37%	2.4	OK	OK	OK	OK	OK	OK
	B1077 Queens Road straight on to B1077 northbound	165	84	84	295	258	286	28	11%	1.7	OK	OK	OK	OK	OK	OK
	A11 off-slip left turn to B1077 Queens Road	166	165	165	78	35	26	-8	-24%	1.5	ОК	ОК	OK	OK	ОК	ОК
	A11 off-slip straight on to A11 on-slip	166	84	84	296	16	19	2	14%	0.5	ОК	ОК	OK	OK	OK	OK
	A11 off-slip right turn to B1077 Northbound	166	84	84	295	61	88	27	44%	3.1	OK	OK	OK	OK	OK	ОК
	B1077 southbound straight on to B1077 Queens Road	295	84	84	165	210	250	40	19%	2.6	OK	OK	OK	OK	OK	OK
A11 / B1077	B1077 souhtbound right turn to A11 on-slip	295	84	84	296	78	84	6	8%	0.7	ОК	ОК	OK	OK	OK	OK
	A11 on-slip left turn to B1077 southbound	264	265	265	168	27	23	-3	-12%	0.7	OK	OK	OK	OK	OK	OK
	A11 off-slip right turn to B1077 southbound A11 off-slip left turn to B1077 Ellingham Road	163 163	85 164	85 164	265 86	27 9	52 14	25 5	95% 56%	4.0 1.5	OK OK	OK OK	OK OK	OK OK	OK OK	OK OK
	A11 off-slip left turn to B1077 Ellingham Road	163	85	85	264	9	14	4	56% 58%	1.5	OK	OK	OK	OK	OK	OK
	B1077 Ellingham Road left turn to A11 on-slip	164	85	85	264	139	151	12	8%	1.0	ОК	ОК	OK	OK	OK	OK
	B1077 Ellingham Road straight on to B1077 southbound	164	85	85	265	235	200	-35	-15%	2.4	OK	OK	OK	OK	OK	OK
	B1077 northbound right turn to A11 on-slip	265	85	85	264	164	187	23	14%	1.7	ОК	ОК	ОК	OK	ОК	ОК
	B1077 northbound straight on to B1077 Elingham Road	265	85	85	164	256	237	-19	-7%	1.2	OK	OK	OK	OK	OK	OK
	A11 on-slip straight on to A11 on-slip	264	88	88	263	270	325	55	21%	3.2	ОК	ОК	OK	OK	OK	OK
A11 On-slip / Deopham Road	A11 on-slip left turn to Deopham Road	264	88	88	89	35	23	-12	-35%	2.3	OK	OK	OK	OK	OK	OK
	Deopham Road left turn to A11 on-slip	89	88	88	263	4	5	1	32%	0.6	OK	OK	OK	OK	OK	OK
	Deopham Road right turn to A11 on-slip	89	88	88	264	27	23	-3	-12%	0.6	OK	OK	OK	OK	OK	OK
	London Road Approach to Roundabout	246	245	245	151	214	238	24	11%	1.6	OK	OK	OK	OK	OK	OK
A11 Roundabout South of Attleborough	All East bound approach to Roundabout Side Roundabout Approach to roundabout	242 56	122c 243	122c 243	122d 122a	1175 80	1218 78	44 -2	4% -2%	1.3 0.2	OK OK	OK OK	OK OK	OK OK	OK OK	OK OK
	A11 Westbound Approach to Roundabout	248	150	150	122a 122b	1011	1145	134	13%	4.1	OK	OK	OK	OK	OK	OK
						1011	1145	154	1070	4.1	ÖK	ÖK	ÖK	OK	OK	OK
			Scree	n Line	S											
	Norwich Road Eastbound	11	70			329	368	39	12%	2.1	ОК	ОК	OK	OK	ОК	ОК
	Norwich Road Westbound	70	11			416	481	65	16%	3.1	ОК	ОК	OK	OK	OK	ОК
	B1077 Station Road Northbound	22	21			345	396	51	15%	2.6	OK	OK	OK	OK	OK	OK
	B1077 Station Road Southbound	19	21	21	22	566	605	39	7%	1.6	ОК	ОК	OK	OK	ОК	OK
Screen Lines	High Street Eastbound	52	47			520	505	-14	-3%	0.6	ОК	ОК	OK	OK	ОК	ОК
	High Street Westbound	47	52			345	324	-22	-6%	1.2	OK	OK	OK	OK	OK	OK
	Queens Road Southbound	2	341	341	1	211	223	11	5%	0.8	OK	OK	OK	OK	OK	OK
	Queens Road Northbound Surrogate Street	2	192	200	10	282	252	-31	-11%	1.9	OK	OK	OK	OK	OK	OK
	Sunogate Street	12	288	288	19	923	955	31	3%	1.0	ОК	ОК	OK	OK	OK	OK
											1	0		n	1	- 1
										FAILED	1 58	0 59	0 59	2 57	1 58	1 58
										OK	30	39	59	57	30	58

FAILED	1	0	0	2
OK	58	59	59	57
%	98%	100%	100%	97%

98%

98%

Attleborough Transport Study PARAMICS MODELS - PM CALIBRATION RESULTS

tion	Year	Movement	A Node	B Node	C Node	D Node	Observed	delled Lig	delled Hea	Modelled	Diff	% Diff	GEH	Within 15%	Within 25%	Within 50%	GEH 5.0	GEH 7.0	GEH 10.
	2003	Church Street Straight on	1	0	0	8	873	779	7	785	-87	-10%	3.0	ОК	ОК	ОК	ОК	ОК	ОК
	2003	Town Centre Car Park Left turn to Church Street	5	0	0	8	219	146	3	149	-69	-32%	5.1	ОК	OK	OK	Failed	ОК	OK
Church Street / Exchange Street / Queens Road	2003	Queens Road to Church Street	341	1	1	0	243	217	3	220	-24	-10%	1.6	OK	OK	OK	OK	OK	OK
	2003	Queens Road to Town Centre Carpark	340	2	2	192	310	265	16	281	-29	-9%	1.7	OK	OK	OK	OK	OK	OK
	2003 2003	Exchange Street Strainght on to Church Street	45 45	3	3	339 340	772 310	692 265	4 16	696 281	-76 -29	-10% -9%	2.8 1.7	OK OK	OK OK	OK OK	OK OK	OK	OK OK
	2003	Exchange Street left turn to Queens Road Church Street straight on to Besthorpe Road	9	10	10	13	122	109	0	109	-13	-11%	1.7	OK	OK	OK	OK	OK OK	OK
	2003	Church Street right turn to Connaught Road	9	10	10	12	611	458	6	464	-148	-24%	6.4	Failed	OK	OK	Failed	OK	OK
Norwich Road / Besthorpe Road / Surrogate Street / Church Street	2003	Norwich Road left turn to Besthorpe Road	11	10	10	13	8	6	0	6	-2	-22%	0.7	OK	OK	OK	OK	OK	OK
	2003	Norwich Road straight on to Surrogate Street	11	10	10	12	469	436	7	443	-26	-6%	1.2	ОК	OK	ОК	ОК	ОК	ОК
	2003	Church Street left to Norwich Road	9	11	11	70	354	357	4	361	7	2%	0.4	OK	OK	OK	OK	OK	OK
	2003	Norwich Road to start of Surrogate Street	70	11	11	10	477	442	7	449	-28	-6%	1.3	ОК	OK	ОК	OK	ОК	OK
	2003	Besthorpe Road left turn to Surrogate Street	13	12	12	288	18	21	0	21	3	19%	0.7	ОК	OK	OK	OK	OK	OK
	2003	Surrogate Street left turn to Thieves Lane	288	19	19	170	96	86	0	86	-9	-10%	1.0	OK	OK	OK	OK	OK	OK
	2003	Surrogate Street to Station Road	288	19	19	21	358 644	342	8	350	-8	-2%	0.4	OK	OK	OK	OK Failed	OK	OK
Surrogate Street / Theives Lane /Station Road / Connaught Road	2003	Surrogate Street to Connaught Road Thieves Lane to Station Road	288 170	19 19	19 19	20 21	12	487 19	5	491 19	-153 7	-24% 57%	6.4 1.8	Failed OK	OK OK	OK OK	OK	OK OK	OK OK
	2008	Thieves Lane to Connaught Road	170	19	19	20	37	45	0	45	7	20%	1.8	OK	OK	OK	OK	OK	OK
	2008	Station Road left turn to Connaught Road	21	20	20	53	517	508	17	526	9	2%	0.4	OK	OK	OK	OK	OK	OK
	2008	High Street straight on to Exchange Street	47	156	156	46	528	475	6	481	-47	-9%	2.1	ОК	OK	OK	ОК	ОК	ОК
Exchange Street / Connaught Road / High Street	2008	Connaught Road righ turn to Exchange Street	155	156	156	46	559	483	14	498	-61	-11%	2.7	OK	OK	OK	OK	OK	OK
	2008	Connaught Road to High Street	155	47	47	52	618	549	8	556	-61	-10%	2.5	ОК	OK	OK	OK	OK	OK
	2008	Norwich Road straight on to Norwich Road over A11	191z	72	72	269	354	307	5	312	-42	-12%	2.3	OK	OK	OK	OK	OK	OK
Norwich Road / A11 Off-slip	2008	Norwich Road straight on to Norwich Road from over A11	269	72	72	191z	144	134	2	136	-9	-6%	0.7	OK	OK	OK	OK	OK	OK
······	2008	A11 off-slip right turn to Norwich Road over A11	271	72	72	269	9	9	0	9	-1	-7%	0.2	OK	OK	OK	OK	OK	OK
	2008	A11 off-slip left turn to Norwich Road	271	72	72	191z	337	315	5	320	-17	-5%	1.0	OK	OK	OK	OK	OK	OK
	2008	Norwich Road straight on to A11 on-slip Norwich Road left turn to Norwich Road	75	74 74	74 74	268 76	237 126	209 106	2	210 110	-27 -16	-11% -13%	1.8 1.5	OK OK	OK OK	OK OK	OK OK	OK OK	OK OK
Norwich Road / Norwich Road	2008	Norwich Road right turn to A11 on slip	75	74	74	268	126	106	0	110	-16 -2	-13%	0.4	OK	OK	OK	OK	OK	OK
	2008	Norwich Road right turn to Norwich Road over A11	76	74	74	75	13	135	2	136	-2	-6%	0.4	OK	OK	OK	OK	OK	OK
	2008	Blackthorn Road right turn to A11 on-slip	298	80	80	296	84	71	0	71	-12	-15%	1.4	OK	OK	OK	OK	OK	OK
	2008	Blackthorn Road left turn to A11 on-slip	298	80	80	299	21	13	0	13	-7	-36%	1.8	OK	OK	OK	OK	OK	OK
A11 On-slip / Blackthorn Road	2008	All on-slip left turn to Blackthorn Road	296	80	80	298	103	86	0	86	-17	-17%	1.8	ОК	OK	OK	OK	ОК	OK
	2008	A11 on-slip straight on to A11 on-slip	296	80	80	299	86	69	9	78	-8	-9%	0.8	ОК	OK	ОК	OK	OK	OK
		A11 on-slip left turn to B1077 Queens Road	296	295	295	84	33	36	0	36	3	10%	0.6	OK	OK	OK	OK	OK	OK
	2008	A11 on-slip left turn to B1077 Northbound	296	295	295	168	51	34	0	34	-17	-34%	2.6	ОК	OK	OK	OK	OK	OK
	2008	B1077 Queens Road left turn to A11 on-slip	165	84	84	296	56	43	6	49	-7	-12%	1.0	ОК	OK	OK	OK	OK	OK
	2008	B1077 Queens Road straight on to B1077 northbound	165	84	84	295	346 48	274	9	284	-63	-18%	3.5	OK	OK	OK	OK	OK	OK
	2008	A11 off-slip left turn to B1077 Queens Road	166 166	165 84	165 84	78 296	48	13 68	0	13 69	-35	-73% -14%	6.4 1.3	ОК	OK OK	OK OK	Failed OK	OK OK	OK OK
	2008	A11 off-slip straight on to A11 on-slip A11 off-slip right turn to B1077 Northbound	166	84	84	290	97	97	2	98	-11 1	-14%	0.1	OK	OK	OK	OK	OK	OK
	2008	B1077 southbound straight on to B1077 Queens Road	295	84	84	165	256	311	9	320	64	25%	3.8	OK	OK	OK	OK	OK	OK
A11 / B1077	2008	B1077 souhtbound right turn to A11 on-slip	295	84	84	296	53	43	2	45	-7	-14%	1.0	ОК	OK	OK	OK	OK	OK
	2008	A11 on-slip left turn to B1077 southbound	264	265	265	168	32	34	0	34	2	8%	0.4	ОК	OK	OK	OK	OK	OK
	2008	A11 off-slip right turn to B1077 southbound	163	85	85	265	37	78	4	82	45	120%	5.8	ОК	OK	OK	Failed	OK	OK
	2008	A11 off-slip left turn to B1077 Ellingham Road	163	164	164	86	10	7	0	7	-3	-31%	1.1	ОК	OK	ОК	OK	ОК	OK
	2008	A11 off-slip straight on to A11 on-slip	163	85	85	264	10	0	0	0	-10	-100%	4.5	OK	OK	OK	OK	OK	OK
		B1077 Ellingham Road left turn to A11 on-slip	164	85	85	264	105	73	0	73	-32	-30%	3.4	OK	OK	OK	OK	OK	OK
		B1077 Ellingham Road straight on to B1077 southbound B1077 northbound right turn to A11 on-slip	164	85	85	265	239	208	8	215	-24	-10%	1.6	OK	OK	OK	OK	OK	OK
		B1077 northbound right turn to A11 on-slip B1077 northbound straight on to B1077 Elingham Road	265 265	85 85	85 85	264 164	106 390	104 297	3	107 305	-85	1% -22%	0.1 4.5	OK OK	OK OK	OK OK	OK OK	OK OK	OK OK
	2008	A11 on-slip straight on to A11 on-slip	264	88	85	263	186	130	3	133	-52	-22 %	4.1	OK	OK	OK	OK	OK	OK
	2008	All on-slip left turn to Deopham Road	264	88	88	89	36	48	0	48	12	34%	1.9	OK	OK	OK	OK	OK	OK
A11 On-slip / Deopham Road	2000	Deopham Road left turn to A11 on-slip	89	88	88	263	8	11	0	11	3	32%	0.9	OK	OK	OK	OK	OK	ОК
	2011	Deopham Road right turn to A11 on-slip	89	88	88	264	33	35	0	35	2	6%	0.4	OK	OK	OK	OK	OK	OK
		London Road Approach to Roundabout	246	245	245	151	226	182	4	186	-40	-18%	2.8	ОК	OK	ОК	ОК	ОК	ОК
A11 Roundabout South of Attleborough		All East bound approach to Roundabout	242	122c	122c	122d	1207	1116	62	1178	-30	-2%	0.9	ОК	OK	ОК	OK	ОК	ОК
Att noundabout south of Attebolough		Side Roundabout Approach to roundabout	56	243	243	122a	80	53	0	53	-27	-34%	3.3	ОК	OK	ОК	OK	ОК	ОК
	2011	A11 Westbound Approach to Roundabout	248	150	150	122b	959	781	47	828	-131	-14%	4.4	OK	OK	OK	OK	ОК	OK
			Screen Li	ne Co	unts														
		Norwich Road Eastbound	11	70			354			361	7	2%	0.4	OK	OK	OK	ОК	OK	OK
		Norwich Road Westbound	70	11			477			449 526	-28	-6%	1.3	OK	OK	OK	OK	OK	OK
		B1077 Station Road Northbound B1077 Station Road Southbound	22 19	21 21	21	22	517 370	362	8	526 370	9 -1	2% 0%	0.4	OK OK	OK OK	OK OK	OK OK	OK OK	OK OK
		High Street Eastbound	52	47	41	~~~	528	302	0	481	-1 -47	-9%	2.1	OK	OK	OK	OK	OK	OK
		High Street Westbound	47	52			618		1	556	-47	-10%	2.1	OK	OK	OK	OK	OK	OK
		Queens Road Southbound	2	341	341	1	243	264	7	271	28	11%	1.7	OK	OK	OK	OK	OK	OK
		Queens Road Northbound	2	192	1		310		1	281	-29	-9%	1.7	OK	OK	OK	OK	OK	OK
		Surrogate Street	12	288	288	19	1081	915	13	928	-153	-14%	4.8	OK	OK	OK	OK	OK	OK
													FAILED	2				0	
													FAILED OK %	2 57 97%	59	59	54	59	