

## Necton

NEIGHBOURHOOD PLAN 2023 - 2036



**Necton Parish Council** 

https://nectonparishcouncil.norfolkparishes.gov.uk/



The preparation of the Neighbourhood Plan has provided an opportunity to identify whether there are buildings or features across the parish that might have special qualities or historic association and make a "positive contribution" to the character of the area in which they sit. Historic England define these as Non-Designated Heritage Assets provide guidance on Local Heritage Listing <sup>1</sup>.

This Appraisal has been prepared to demonstrate how 17 properties or features that have been identified during the preparation of the Necton Neighbourhood Plan satisfy Historic England's guidance on Local Heritage Listing referred to above.

Local Plan Policy ENV 08 states that proposals should be expected to conserve, or wherever possible enhance the historic character, appearance and setting of non-designated historic assets.

## **Appraisal**

The following pages provide an assessment of each Local Heritage Asset against the guidance contained in Historic England's guidance.

Maps in this document are reproduced from the Ordnance Survey Map.

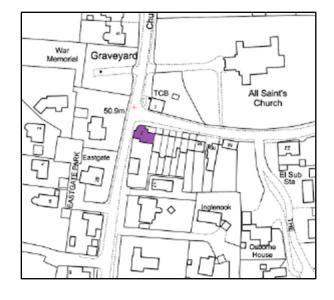
© Contains Ordnance Survey Data. Crown Copyright and database right. 2022. All rights reserved (1000521129) 2023

<sup>&</sup>lt;sup>1</sup> See <a href="https://historicengland.org.uk/images-books/publications/local-heritage-listing-advice-note-7/heag018-local-heritage-listing/">https://historicengland.org.uk/images-books/publications/local-heritage-listing-advice-note-7/heag018-local-heritage-listing/</a>

Building / Feature	Former library and
	reading rooms
Address	22 School Road
Description	Built in a prominent
	position opposite the
	church
Archaeological Interest	None known
Architectural Interest	L-plan, in Tudor style, of
	two stories mullioned
	windows, door in. angle;
	commemorative plaque on
	gable facing road. Two
	chimney stacks. Studded
	front door. Brick
	construction.
Artistic Interest	None evident
Historic Interest	Built in 1861 as a gift to the
	village from Lieut. Col.
	Mason of Necton Hall. It
	was intended as a reading
	room library and young
	men's hostel. Became a
	private house in 1950.



Building / Feature	Old Post Office
Address	2 School Road
Description	Octagonal frontage brick
	building painted white with
	sash windows
Archaeological Interest	None known
Architectural Interest	None
Artistic Interest	None evident
Historic Interest	This was the original Post
	Office for the village. It
	closed in 2001 and was
	converted to residential use
	in 2003. Part of the old Post
	Office was a brick
	outbuilding alongside Tuns
	Road which has had many
	names carved into the soft
	red bricks over the years by
	local youths.



Building / Feature	Former farmhouse and dairy buildings
Address	9-11 School Road
Description	Built from red bricks with a traditional Norfolk tile roof, the original farmhouse and cottage have been extensively altered but the original large central chimney still dominates the cottages.
Archaeological Interest	None known
Architectural Interest	The property is built with traditional Norfolk red brick with lime, flint and horse hair mortar. There is masonry detailing above the brick arched windows with hand-crafted voussoir bricks which are finished with lime plaster.
Artistic Interest	None evident
Historic Interest	The property is over 200 years old and was originally a dairy farm and a large cottage. It has since become residential



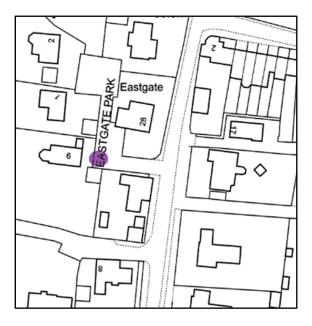
Building / Feature	Swiss Cottage
Address	Tuns Road
Description	Tudor-style house
Archaeological Interest	None known
Architectural Interest	Built in the Tudor style with jettying and half-timbered facade.
Artistic Interest	None evident
Historic Interest	Built by the Mason family in the 1860s.



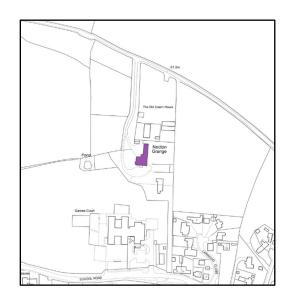
Building / Feature	Old Blacksmith's building,
Address	<b>Church Farm, Tuns Road</b>
Description	Clay lump and timber clad
	with tiled roof. In poor
	repair.
Archaeological Interest	None known
Architectural Interest	None
Artistic Interest	None evident
Historic Interest	In use as a blacksmiths until
	the 1960s.



Building / Feature	Plaque identifying the location of the Community Coal
Address	Eastgate Park
Description	Nothing survives of the coal house but a plaque records the site
Archaeological Interest	None
Architectural Interest	None
Artistic Interest	None
Historic Interest	Built in the late 1700s by the Mason family who owned Necton Hall for the benefit of the village poor. There was a trust set up at the time to provide coal that wound up in the 1960s. A man found a stone with a date from the coal house in his garden near the graveyard West side.



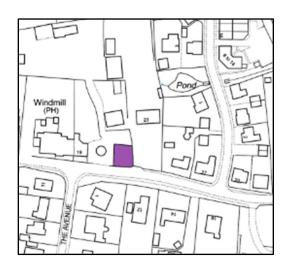
Building / Feature	Old Rectory
Address	St Andrews Lane
Description	Brick building with sash
	windows
Archaeological Interest	None
Architectural Interest	No original features remain
Artistic Interest	None
Historic Interest	This building was the
	Rectory for All Saints
	Church until it was sold off
	in 1957. It operated as a
	market garden then
	became 5 flats before
	operating as a care home
	for 25 years. Now a private
	residence.



Building / Feature	Former Necton Mill
Address	21 Mill Street
Description	Remains of a 5-storey wind-
	driven corn mill.
Archaeological Interest	None
Architectural Interest	None
Artistic Interest	None
Historic Interest	A mill was recorded in
	Necton as far back as 1086
	in the Domesday Book. The
	present mill dates from
	1782 and operated until
	1911 when it became
	derelict. By 1939 it had
	become a three-storey
	dwelling, reduced today to
	a single storey building
	used for storage.



Building / Feature	Necton Mill buildings
Address	Mill Street
Description	Various buildings
	surrounding the base of the
	mill
Archaeological Interest	None
Architectural Interest	None
Artistic Interest	None
Historic Interest	Once owned and run by the
	Nelson family.



Building / Feature	Old Butcher's building
Address	Mill Street
Description	Rendered Brick with some
	exposed timbers. Flint
	garden wall to the road
Archaeological Interest	None
Architectural Interest	None
Artistic Interest	None
Historic Interest	The butcher relocated to
	more modern premises in
	Chantry Court in 2002 and
	the building was changed
	to residential use.



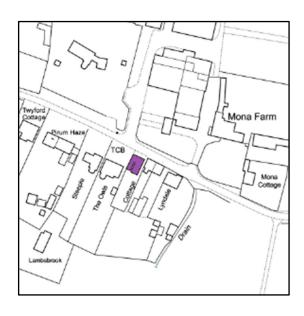
Building / Feature	Former Methodist Chapel
Address	52 Chantry Lane
Description	Brick and flint construction
	with tiled roof
Archaeological Interest	None
Architectural Interest	None
Artistic Interest	None
Historic Interest	It was founded before 1905.
	It closed before 1978. The
	Wesleyan Methodist church
	was formed in the 18th
	century from religious
	societies founded by John
	Wesley and his preachers. It
	suffered many secessions,
	but was the largest
	Nonconformist
	denomination in the 19th
	century. In 1932 the
	Wesleyan Methodists
	joined with the Primitive
	Methodists and the United
	Methodists to form the
	Methodist Church of Great
	Britain.



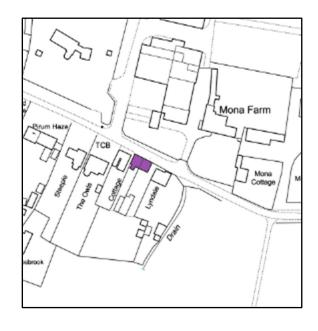
B 1111 / F /	
Building / Feature	Old Good woman public
	house
Address	Chantry Lane
Description	Built from local red bricks
	with Norfolk tiled roof
Archaeological Interest	None
Architectural Interest	None
Artistic Interest	None
Historic Interest	The Good Woman was first
	granted a licence as a
	beerhouse in 1789 later
	gaining a fully license. It
	was owned by various
	breweries including
	Swaffham Brewery,
	Swaffham Brewery, Cann &
	Clarke, Morgans and
	Bullards. By 1962 it had
	closed it doors for the last
	time and the site sold off.
	Out of the large site and
	many out buildings only the
	inn itself remains. The old
	pub game "Penny In The
	Hole" was played here to at
	least the 1950's using
	George IV pennies.



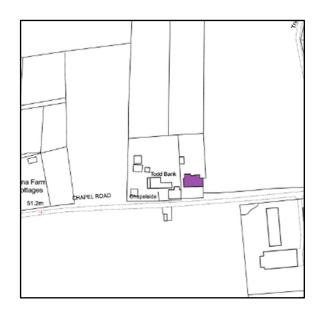
<b>Building / Feature</b>	Pear Tree Cottage
Address	Chapel Road
Description	Brick cottage
Archaeological Interest	None
Architectural Interest	None
Artistic Interest	Ray Royer lived in the
	cottage with his parents
	when he sang the song A
	Whiter Shade of Pale
	version 1 with Procul
	Harem.
Historic Interest	None



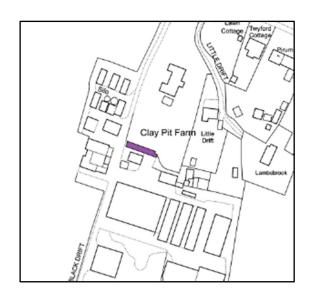
Building / Feature	West Cottage
Address	Chapel Road
Description	Brick cottages
Archaeological Interest	None
Architectural Interest	None
Artistic Interest	None
Historic Interest	This was Dorothy Green's
	shop called West Cottage
	since 1986 It was referred
	to the The Mother of
	Necton as a place to buy
	essentials such as tobacco,
	candles and rat poison!
	Locals talk of being able to
	buy single cigarettes and 5
	Players Weights cigarettes
	in a small flat packet. A
	parrot was a well-known
	resident and said to have a
	colourful vocabulary. The
	original washing copper
	and bread oven survives.
	The front door and window
	to the road are original.
	Dorothy Green was born in
	the old Good Woman
	public house when her
	father was the publican.



<b>Building / Feature</b>	Former Baptist Chapel
Address	Chapel Road
Description	Now a private residence
	with little of the original
	features obvious externally.
Archaeological Interest	None
Architectural Interest	None
Artistic Interest	None
Historic Interest	The chapel was built in the 1860s. The last minister's grave stone resided in front of the chapel surrounded by iron railings but has since been moved to the rear garden with other headstones.



Building / Feature	Mother of Necton's
building / reature	
	cottage remains
Address	Situated on Black Drift,
	now part of Clay Pit Farm
Description	Brick, flint and clay lump
	cottage with tiled roof now
	used as a farm outbuilding
	for storing seed.
Archaeological Interest	None
Architectural Interest	None
Artistic Interest	None
Historic Interest	Eliza Brown married Walter
	Ong in 1904, She was the
	local midwife. Loved and
	trusted by all, who because
	of the number of babies
	she helped bring into the
	world and because
	everyone went to her with
	their problems, became
	known as the Mother of
	Necton.



Building / Feature	Old Carpenters Arms public house
Address	Ivy Todd
Description	Low-ceilinged cottage in road-junction position
Archaeological Interest	None
Architectural Interest	None
Artistic Interest	None
Historic Interest	Operated as a pub for cattle drovers. The first recorded licensee was Matthew Dickerson who ceased being the landlord in 1832. The pub was closed in 1953. It is now a residential cottage.

